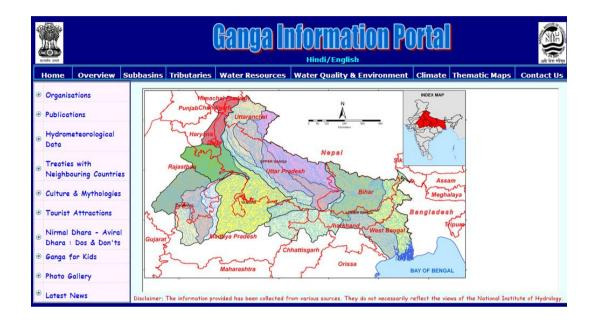
### DEVELOPMENT OF GANGA INFORMATION PORTAL





NATIONAL INSTITUTE OF HYDROLOGY ROORKEE – 247 667 2017 – 2018 Director : Dr. S. K. Jain, Scientist 'G'

Head : Dr. Sanjay. K. Jain, Scientist 'G'

Study Team : Mrs. Deepa Chalisgaonkar, Scientist 'G'

Er. D. S. Rathore, Scientist 'F'

Er. Manish K. Nema, Scientist 'C'

Dr. Sanjay K Jain, Scientist 'G'

Dr. P. K. Mishra, Scientist 'C'

Er. P.K. Agarwal, Scientist 'C'

### **CONTENTS**

| 1.0       INTRODUCTION       1         2.0       OBJECTIVES       2         3.0       WEB PORTAL – A MODERN WAY OF INFORMATION DISSEMINATION       3         4.0       DESIGN AND DEVELOPMENT OF GANGA INFORMATION PORTAL       3         4.1       Capabilities       4         4.2       Thin Web Client Architecture       6         4.3       Thematic Contents       6         4.3.1       Overview       7         4.3.2       Subbasins       7         4.3.3       Tributaries       7         4.3.4       Water Resources       7         4.3.5       Water Quality and Environment       7         4.3.6       Climate       8         4.3.7       Thematic Maps       8         4.3.8       Organisations       10         4.3.9       Publication       11         4.3.10       Spatial Data       11         4.3.11       Treaties with Neighbouring Countries       11         4.3.12       Culture and Mythologies       11         4.3.14       Nirmal Dhara - Aviral Dhara : Dos & Don'ts       11         4.3.15       Ganga For Kids       12         4.3.17       Photo Gallery       12 |      |  | Page No. |
|--|------|--|----------|
| 3.0       WEB PORTAL – A MODERN WAY OF INFORMATION DISSEMINATION       3         4.0       DESIGN AND DEVELOPMENT OF GANGA INFORMATION PORTAL       3         4.1       Capabilities       4         4.2 Thin Web Client Architecture       6         4.3 Thematic Contents       6         4.3.1 Overview       7         4.3.2 Subbasins       7         4.3.4 Water Resources       7         4.3.5 Water Quality and Environment       7         4.3.6 Climate       8         4.3.7 Thematic Maps       8         4.3.8 Organisations       10         4.3.9 Publication       11         4.3.10 Spatial Data       11         4.3.11 Treaties with Neighbouring Countries       11         4.3.12 Culture and Mythologies       11         4.3.13 Tourist Attractions       11         4.3.14 Nirmal Dhara - Aviral Dhara : Dos & Don'ts       11         4.3.15 Ganga For Kids       12         4.3.17 Photo Gallery       12         4.3.18 Contact Us       12         5.0       SOME OF THE RESULTS       12         6.0       CONCLUSION       17   | 1.0  | INTRODUCTION   | 1        |
| 4.0       DESIGN AND DEVELOPMENT OF GANGA INFORMATION PORTAL         4.1 Capabilities       4         4.2 Thin Web Client Architecture       6         4.3 Thematic Contents       6         4.3.1 Overview       7         4.3.2 Subbasins       7         4.3.3 Tributaries       7         4.3.4 Water Resources       7         4.3.5 Water Quality and Environment       7         4.3.6 Climate       8         4.3.7 Thematic Maps       8         4.3.8 Organisations       10         4.3.9 Publication       11         4.3.10 Spatial Data       11         4.3.11 Treaties with Neighbouring Countries       11         4.3.12 Culture and Mythologies       11         4.3.13 Tourist Attractions       11         4.3.14 Nirmal Dhara - Aviral Dhara : Dos & Don'ts       11         4.3.15 Ganga For Kids       12         4.3.17 Photo Gallery       12         4.3.18 Contact Us       12         5.0 SOME OF THE RESULTS       12         6.0 CONCLUSION       17  | 2.0  | OBJECTIVES   | 2        |
| 4.1 Capabilities       4         4.2 Thin Web Client Architecture       6         4.3 Thematic Contents       6         4.3.1 Overview       7         4.3.2 Subbasins       7         4.3.3 Tributaries       7         4.3.4 Water Resources       7         4.3.5 Water Quality and Environment       7         4.3.6 Climate       8         4.3.7 Thematic Maps       8         4.3.8 Organisations       10         4.3.9 Publication       11         4.3.10 Spatial Data       11         4.3.11 Treaties with Neighbouring Countries       11         4.3.12 Culture and Mythologies       11         4.3.13 Tourist Attractions       11         4.3.14 Nirmal Dhara - Aviral Dhara : Dos & Don'ts       11         4.3.15 Ganga For Kids       12         4.3.17 Photo Gallery       12         4.3.18 Contact Us       12         5.0 SOME OF THE RESULTS       12         6.0 CONCLUSION       17   | 3.0  | WEB PORTAL – A MODERN WAY OF INFORMATION DISSEMINATION | N 3      |
| 4.2 Thin Web Client Architecture       6         4.3 Thematic Contents       6         4.3.1 Overview       7         4.3.2 Subbasins       7         4.3.3 Tributaries       7         4.3.4 Water Resources       7         4.3.5 Water Quality and Environment       7         4.3.6 Climate       8         4.3.7 Thematic Maps       8         4.3.8 Organisations       10         4.3.9 Publication       11         4.3.10 Spatial Data       11         4.3.11 Treaties with Neighbouring Countries       11         4.3.12 Culture and Mythologies       11         4.3.13 Tourist Attractions       11         4.3.14 Nirmal Dhara - Aviral Dhara : Dos & Don'ts       11         4.3.15 Ganga For Kids       12         4.3.17 Photo Gallery       12         4.3.18 Contact Us       12         5.0 SOME OF THE RESULTS       12         5.0 CONCLUSION       17  | 4.0  | DESIGN AND DEVELOPMENT OF GANGA INFORMATION PORTAL     | 3        |
| 4.2 Thin Web Client Architecture       6         4.3 Thematic Contents       6         4.3.1 Overview       7         4.3.2 Subbasins       7         4.3.3 Tributaries       7         4.3.4 Water Resources       7         4.3.5 Water Quality and Environment       7         4.3.6 Climate       8         4.3.7 Thematic Maps       8         4.3.8 Organisations       10         4.3.9 Publication       11         4.3.10 Spatial Data       11         4.3.11 Treaties with Neighbouring Countries       11         4.3.12 Culture and Mythologies       11         4.3.13 Tourist Attractions       11         4.3.14 Nirmal Dhara - Aviral Dhara : Dos & Don'ts       11         4.3.15 Ganga For Kids       12         4.3.17 Photo Gallery       12         4.3.18 Contact Us       12         5.0 SOME OF THE RESULTS       12         5.0 CONCLUSION       17  |      | 4.1 Capabilities                                       | 4        |
| 4.3.1 Overview 7 4.3.2 Subbasins 7 4.3.3 Tributaries 7 4.3.4 Water Resources 7 4.3.5 Water Quality and Environment 7 4.3.6 Climate 8 4.3.7 Thematic Maps 8 4.3.8 Organisations 10 4.3.9 Publication 11 4.3.10 Spatial Data 11 4.3.11 Treaties with Neighbouring Countries 11 4.3.12 Culture and Mythologies 11 4.3.13 Tourist Attractions 11 4.3.15 Ganga For Kids 12 4.3.16 Search 12 4.3.17 Photo Gallery 12 4.3.18 Contact Us 12 5.0 SOME OF THE RESULTS 12   |      | <del>-</del>   | 6        |
| 4.3.2 Subbasins       7         4.3.3 Tributaries       7         4.3.4 Water Resources       7         4.3.5 Water Quality and Environment       7         4.3.6 Climate       8         4.3.7 Thematic Maps       8         4.3.8 Organisations       10         4.3.9 Publication       11         4.3.10 Spatial Data       11         4.3.11 Treaties with Neighbouring Countries       11         4.3.12 Culture and Mythologies       11         4.3.13 Tourist Attractions       11         4.3.14 Nirmal Dhara - Aviral Dhara : Dos & Don'ts       11         4.3.15 Ganga For Kids       12         4.3.16 Search       12         4.3.17 Photo Gallery       12         4.3.18 Contact Us       12         5.0 SOME OF THE RESULTS       12         6.0 CONCLUSION       17   |      | 4.3 Thematic Contents                                  | 6        |
| 4.3.3 Tributaries       7         4.3.4 Water Resources       7         4.3.5 Water Quality and Environment       7         4.3.6 Climate       8         4.3.7 Thematic Maps       8         4.3.8 Organisations       10         4.3.9 Publication       11         4.3.10 Spatial Data       11         4.3.12 Culture and Mythologies       11         4.3.12 Culture and Mythologies       11         4.3.13 Tourist Attractions       11         4.3.14 Nirmal Dhara - Aviral Dhara : Dos & Don'ts       11         4.3.15 Ganga For Kids       12         4.3.16 Search       12         4.3.17 Photo Gallery       12         4.3.18 Contact Us       12         5.0 SOME OF THE RESULTS       12         6.0 CONCLUSION       17  |      | 4.3.1 Overview   | 7        |
| 4.3.4 Water Resources 7 4.3.5 Water Quality and Environment 7 4.3.6 Climate 8 4.3.7 Thematic Maps 8 4.3.8 Organisations 10 4.3.9 Publication 11 4.3.10 Spatial Data 11 4.3.11 Treaties with Neighbouring Countries 11 4.3.12 Culture and Mythologies 11 4.3.13 Tourist Attractions 11 4.3.14 Nirmal Dhara - Aviral Dhara : Dos & Don'ts 11 4.3.15 Ganga For Kids 12 4.3.16 Search 12 4.3.17 Photo Gallery 12 4.3.18 Contact Us 15.0 SOME OF THE RESULTS 16.0 CONCLUSION 17   |      | 4.3.2 Subbasins  | 7        |
| 4.3.5 Water Quality and Environment 7 4.3.6 Climate 8 4.3.7 Thematic Maps 8 4.3.8 Organisations 10 4.3.9 Publication 11 4.3.10 Spatial Data 11 4.3.11 Treaties with Neighbouring Countries 11 4.3.12 Culture and Mythologies 11 4.3.13 Tourist Attractions 11 4.3.14 Nirmal Dhara - Aviral Dhara : Dos & Don'ts 11 4.3.15 Ganga For Kids 12 4.3.16 Search 12 4.3.17 Photo Gallery 12 4.3.18 Contact Us 15.0 SOME OF THE RESULTS 16.0 CONCLUSION 17   |      | 4.3.3 Tributaries                                      | 7        |
| 4.3.6 Climate  4.3.7 Thematic Maps  8  4.3.8 Organisations  10  4.3.9 Publication  11  4.3.10 Spatial Data  11  4.3.11 Treaties with Neighbouring Countries  11  4.3.12 Culture and Mythologies  11  4.3.13 Tourist Attractions  11  4.3.14 Nirmal Dhara - Aviral Dhara : Dos & Don'ts  11  4.3.15 Ganga For Kids  12  4.3.16 Search  12  4.3.17 Photo Gallery  4.3.18 Contact Us  12  5.0 SOME OF THE RESULTS  12  6.0 CONCLUSION  17   |      | 4.3.4 Water Resources                                  | 7        |
| 4.3.7 Thematic Maps 4.3.8 Organisations 10 4.3.9 Publication 11 4.3.10 Spatial Data 11 4.3.11 Treaties with Neighbouring Countries 11 4.3.12 Culture and Mythologies 11 4.3.13 Tourist Attractions 11 4.3.14 Nirmal Dhara - Aviral Dhara : Dos & Don'ts 11 4.3.15 Ganga For Kids 12 4.3.16 Search 12 4.3.17 Photo Gallery 12 4.3.18 Contact Us 12 5.0 SOME OF THE RESULTS 12 6.0 CONCLUSION 17   |      | 4.3.5 Water Quality and Environment                    | 7        |
| 4.3.8 Organisations 10 4.3.9 Publication 11 4.3.10 Spatial Data 11 4.3.11 Treaties with Neighbouring Countries 11 4.3.12 Culture and Mythologies 11 4.3.13 Tourist Attractions 11 4.3.14 Nirmal Dhara - Aviral Dhara : Dos & Don'ts 11 4.3.15 Ganga For Kids 12 4.3.16 Search 12 4.3.17 Photo Gallery 12 4.3.18 Contact Us 12 5.0 SOME OF THE RESULTS 12 CONCLUSION 17   |      | 4.3.6 Climate  | 8        |
| 4.3.9 Publication 11 4.3.10 Spatial Data 11 4.3.11 Treaties with Neighbouring Countries 11 4.3.12 Culture and Mythologies 11 4.3.13 Tourist Attractions 11 4.3.14 Nirmal Dhara - Aviral Dhara : Dos & Don'ts 11 4.3.15 Ganga For Kids 12 4.3.16 Search 12 4.3.17 Photo Gallery 12 4.3.18 Contact Us 12 5.0 SOME OF THE RESULTS 12 6.0 CONCLUSION 17  |      | 4.3.7 Thematic Maps                                    | 8        |
| 4.3.10 Spatial Data       11         4.3.11 Treaties with Neighbouring Countries       11         4.3.12 Culture and Mythologies       11         4.3.13 Tourist Attractions       11         4.3.14 Nirmal Dhara - Aviral Dhara : Dos & Don'ts       11         4.3.15 Ganga For Kids       12         4.3.16 Search       12         4.3.17 Photo Gallery       12         4.3.18 Contact Us       12         5.0 SOME OF THE RESULTS       12         6.0 CONCLUSION       17   |      | 4.3.8 Organisations                                    | 10       |
| 4.3.11 Treaties with Neighbouring Countries  4.3.12 Culture and Mythologies  11  4.3.13 Tourist Attractions  11  4.3.14 Nirmal Dhara - Aviral Dhara : Dos & Don'ts  11  4.3.15 Ganga For Kids  12  4.3.16 Search  12  4.3.17 Photo Gallery  4.3.18 Contact Us  12  5.0 SOME OF THE RESULTS  12  6.0 CONCLUSION  17   |      | 4.3.9 Publication                                      | 11       |
| 4.3.12 Culture and Mythologies  4.3.13 Tourist Attractions  11  4.3.14 Nirmal Dhara - Aviral Dhara : Dos & Don'ts  11  4.3.15 Ganga For Kids  12  4.3.16 Search  12  4.3.17 Photo Gallery  4.3.18 Contact Us  5.0 SOME OF THE RESULTS  12  6.0 CONCLUSION  17  |      | 4.3.10 Spatial Data                                    | 11       |
| 4.3.13 Tourist Attractions 11 4.3.14 Nirmal Dhara - Aviral Dhara : Dos & Don'ts 11 4.3.15 Ganga For Kids 12 4.3.16 Search 12 4.3.17 Photo Gallery 12 4.3.18 Contact Us 12 5.0 SOME OF THE RESULTS 12 6.0 CONCLUSION 17   |      | 4.3.11 Treaties with Neighbouring Countries            | 11       |
| 4.3.14 Nirmal Dhara - Aviral Dhara : Dos & Don'ts       11         4.3.15 Ganga For Kids       12         4.3.16 Search       12         4.3.17 Photo Gallery       12         4.3.18 Contact Us       12         5.0 SOME OF THE RESULTS       12         6.0 CONCLUSION       17   |      | 4.3.12 Culture and Mythologies                         | 11       |
| 4.3.15 Ganga For Kids 4.3.16 Search 12 4.3.17 Photo Gallery 12 4.3.18 Contact Us 12 5.0 SOME OF THE RESULTS 12 6.0 CONCLUSION 17   |      | 4.3.13 Tourist Attractions                             | 11       |
| 4.3.16 Search 12 4.3.17 Photo Gallery 12 4.3.18 Contact Us 12 5.0 SOME OF THE RESULTS 12 6.0 CONCLUSION 17   |      | 4.3.14 Nirmal Dhara - Aviral Dhara : Dos & Don'ts      | 11       |
| 4.3.17 Photo Gallery       12         4.3.18 Contact Us       12         5.0 SOME OF THE RESULTS       12         6.0 CONCLUSION       17  |      | 4.3.15 Ganga For Kids                                  | 12       |
| 4.3.18 Contact Us 12 5.0 SOME OF THE RESULTS 12 6.0 CONCLUSION 17  |      | 4.3.16 Search  | 12       |
| 5.0 SOME OF THE RESULTS 12<br>6.0 CONCLUSION 17  |      | 4.3.17 Photo Gallery                                   | 12       |
| 6.0 CONCLUSION 17  |      | 4.3.18 Contact Us                                      | 12       |
|  | 5.0  | SOME OF THE RESULTS                                    | 12       |
| REFERENCES 18  | 6.0  | CONCLUSION   | 17       |
|  | REFE | ERENCES  | 18       |

# LIST OF FIGURES

| <u>Figure. No.</u> | <u>Title</u>   | Page No. |
|--------------------|--|----------|
| 1                  | Schematic Diagram of GIP                                     | 4        |
| 2                  | The Homepage of GIP  | 5        |
| 3                  | Subbasins of Ganga Basin                                     | 12       |
| 4                  | Details of States and Districts in Ganga Basin               | 13       |
| 5                  | Annual Average Rainfall Map of Ganga Basin                   | 13       |
| 6                  | Ground Water Level Fluctuations in Ganga Basin               | 14       |
| 7                  | Information for Maintaining Nirmal and Aviral Dhara of Ganga | 14       |
| 8                  | Information about Publications related to Ganga              | 15       |
| 9                  | List of Papers Published related to Ganga                    | 15       |
| 10                 | Population Density in Ganga Basin                            | 16       |
| 11                 | List of Tributaries of Ganga Basin                           | 16       |
| 12                 | List of Reports Published related to Ganga                   | 17       |

# LIST OF TABLES

| <u>Table No.</u> | <u>Title</u>                  | <u>Page No.</u> |
|------------------|-------------------------------|-----------------|
| 1                | Different Themes of GIP       | 9               |
| 2                | Other Important Themes of GIP | 10              |

#### 1.0 INTRODUCTION

Rapidly increasing population, rising standards of living and exponential growth of industrialization and urbanization have exposed water resources, in general, and rivers, in particular, to various forms of degradation. The mighty Ganga is no exception. The river Ganga has been a cradle of human civilization since time immemorial and occupies a unique position in the ethos of people of India. It is the most sacred as well as one of the most exploited rivers of India. The river Ganga has significant economic, environmental and cultural value in India. Emotional attachment to the river and the centers of pilgrimage on its banks runs deep and long in the Indian History. It emerges from Gangotri Glacier in Uttarakhand and is commonly called as Bhagirathi in the stretch Gangotri to Devprayag and Hubli in the stretch Farakka to Ganga Sagar. Ganga is a trans-international river, traversing through four countries, namely India, Nepal, Tibet (China), and Bangladesh. The major part of the geographical area of the Ganga basin lies in India. Rising in the Himalayas and emptying into the Bay of Bengal, it drains a quarter of the territory of India. The Ganga basin extends over an area of 1,086,000 km<sup>2</sup>. It lies between east longitudes 73°30' to 89°0' and north latitudes 22°30' to 31°30'. The total length of the Ganga River is 2,525 km. and its basin accounts for 26% of India's landmass, 30% of its water resources and more than 40% of its population.

With such a vast geographical extent having an intricate network of rivers, dams, canals and numerous other ways of water supply, varied climate, land use, land cover, wildlife, demography and socio-economic situation, resource planning along with R & D activities have a very important role to play for the better management of Ganga Basin. This is especially noteworthy in the light of new issues like global warming and water treaties. Various types of information along with latest developments are required for better management of the basin. There are lot of information on Ganga basin is being collected, collated, and compiled by different institutions/ organizations and agencies of both State and Central Governments. Many NGOs are also involved in different activities related to Ganga basin with possession of valuable information. A number of conferences are also being organized on various aspects related to Ganga basin. There are also a number of publications including books, journal papers, reports etc. on Ganga basin. But all this information is scattered, fragmented and unavailable on one platform to cater the need of multiple users. Ministry of Water Resources, River Development and Ganga Rejuvenation (MoWR, RD & GR) is putting more emphasize on restoring the rivers of the country into 'Nirmal' and 'Aviral' including river Ganga. In addition to this, the government has launched the ambitious 'Namami Gange', an Integrated Ganga Conservation Mission with activities related with conservation and rejuvenation of the river Ganga.

Thus, Ganga basin which has multi-sectoral, multi-dimensional and multi-stakeholder nature of activities can be managed more efficiently with the benefit of an adequate knowledge base, targeted advanced research, and awareness building. Earlier all the related information was available only in physical files that were accessible only at few places. This placed a heavy restriction on information availability and thus hampered its study and understanding. This is where the idea of a web enabled information system takes its root. There is a need to develop an information system on river Ganga to publish all these activities using internet which itself is a powerful and democratic source of information and knowledge. It is the need of the hour to develop a web-based platform where different types of information (facts, publications, maps, photographs etc.) related to Ganga basin is available at one place. 'Ganga Information Portal' (GIP), has been developed at National Institute of Hydrology, is a step in this direction.

#### 2.0 OBJECTIVE

Ganga Information Portal is envisaged to provide a unique platform comprising multisource information related to various aspects of Ganga basin. GIP will be one of its kinds of portal which will include the state of art scientific and technical knowledge about the river Ganga.

The major objectives for developing such a portal are:

- To collect scientific and technical information about river Ganga from varied sources, organize it in standardized format and provide a thin client scalable web enabled information system.
- To provide easier, faster access, sharing of consistent and authentic information through a centralized repository in public domain by developing a knowledge/ information e-portal (GIP) with updated information on Ganga basin
- To provide relevant and useful content in a highly uniform, customisable, user-friendly and personalised way for several key areas related to public interest.
- To operate, update and maintain the e-portal on 24 X 7 basis

The Ganga Information Portal has been developed to make all the available information related to Ganga basin through a web-based system to be available throughout the world over internet using latest web technologies for dissemination so that the user is able to get the information that they are looking for in an intuitive and good looking form.

#### 3.0 WEB PORTAL AND THEIR ROLE IN INFORMATION DISSEMINATION

The developments in information and communication technology (ICT) have created new opportunities for enhancing the efficiency of information delivery. Attempts to create information system have been made throughout the world over the past few years. While these system constituted of looking up information from files, the availability of cheap processing

power and Internet to disseminate it has ushered in a new era for creating a web based information system using a web portal.

A Web portal can be defined as a website for a specific audience that aggregates an array of contents and provides a variety of services including search engines. Over the years, portals have become popular in the information system community. A number of web portals on various themes are being developed in the country. The development of portal concept has opened new possibilities of information sharing. A web portal acts as a gateway to give access to other sites by aggregating information from multiple sources and makes that information available to various users. It offers centralized access to all relevant content and applications. The information dissemination using a portal has several significant advantages like:

- Platform independent system
- ❖ No Installation required
- ❖ Thin client; maintenance is minimized.
- Quick and timely access, anytime, and from anywhere in the world
- ❖ Larger access to the products in a more structured manner

Moreover, the limitation of a portal for information dissemination is it needs of internet connectivity, data security softwares etc.

#### 4.0 DESIGN AND DEVELOPMENT OF GANGA INFORMATION PORTAL

The fundamental design criterion for the GIP is to cast it as a geo-spatial, information repository system. There are several features and advantages that derive from the decision to create GIP. Using standard internet and Web-based programming protocols (HTML, full W3C compliance, java scripting, vb scripting), it has full portability. Through graphical user interfaces (GUIs) and geo-spatial map retrieval, the otherwise complex GIP codes are transparent to the users, thus making the system highly user-friendly.

The GIP has been developed in the form of a web-based frame work to take many different pieces of related information from a variety of sources and merge them together in a single system. It consists of a systematic sequence of themes split up into various sub themes. It is a comprehensive, reliable, user-friendly and easily accessible information system. The information includes the spatial as well as attributes data like locations of dams, major river sub basins, major tributaries etc. The modular system design allows new information to be easily incorporated.

The schematic diagram GIP is shown in fig.1.

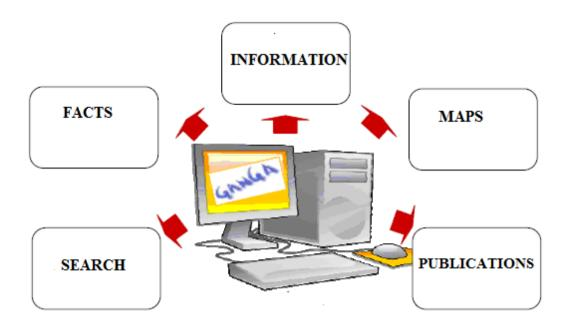


Figure 1: Schematic Diagram of GIP

The GIP offers a summary of information related to Ganga River enhanced with tables and figures. It will depicts the Ganga basin / sub-basin level thematic maps and related information, with themes such as topography, river sub basins, climate, water resources utilization, thematic maps and water facts etc.. The contents of the system and its presentation are useful for meeting the information demand expressed through the different areas of public interest e.g. research, education, economy and politics.

Industry-standard web technologies integrate the flows and provide access to the system via secure web pages. The modular system design allows new information to be easily incorporated.

A large collection of thematic maps at A4 size scale at basin / sub-basin level and related information, tables and diagrams from various sources with an interactive interface that allows the user also to access all the information, has been included in the system. This information can then be imported and used for further individual applications. The GIP is not intended to be a supplier of current data.

#### 4.1 Capabilities

- Integration of diverse information sources
- Simple and user-friendly presentation of thematic maps and associated information through web / CD-ROM and built on industry-standard platforms;
- To maintain the cartographic identity of the information related to Ganga basin through links for maps and tables, texts, graphics

- Distribution without extra individual license costs (software, data) through a flexible framework for expansion over time to accommodate changes in requirements.
- Frequent updation so as to contain the latest information.

The development of the system involve mainly coding/programming of the various interfaces. The portal has been developed in Tab structure with menus and sub-menus. Codes have been written for each of the sub modules. There exist a homepage which contains the features that are common to every module; this includes the various banners and side bars, which are seen on all of the pages.

The homepage of the system is shown in figure 2.

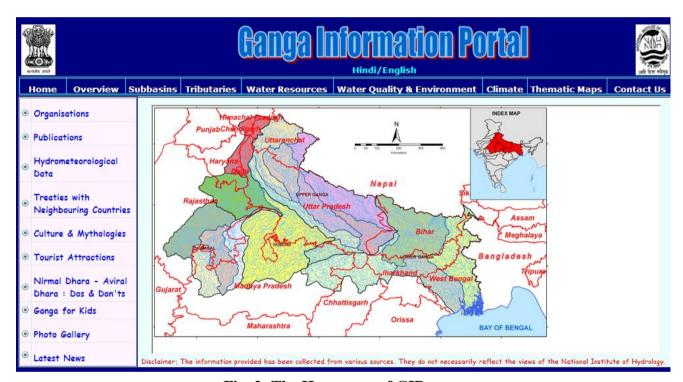


Fig. 2: The Homepage of GIP

The framework has been developed using World Wide Web (WWW) technology. The WWW technology is based on an open unstructured distributed hypermedia information system. It consists of non-linear, flexibly linked HTML (Hyper Text Media Language) documents, in which different types of WWW objects can be embedded. This allows interactive components to be integrated, besides multi-media objects like images, videos and audio sequence. In this way, the WWW provides new possibilities and features for information presentation, documentation and exchange and sharing.

The system has been developed in HTML and java script language as hypertext is a way of presenting information so that it can be looked at in a non-sequential way, regardless of how the

original topics were organised in the document. Hypertext has been designed to allow the system to respond to the nonlinear way that human think and access information. In other words, it functions by association, rather than by the linear arrangement of films, books. The hypertext applications can be browsed with great flexibility. When this link is selected, the browser pulls the associated document and displays it, even though it may be on a different computer system, thousands of miles away.

Users can use the software with the help of any web browser. The main and drop down menus allow the user to interact with the system very easily. The information relating to the Ganga will be collected from many different sources, agencies and organizations and will be arranged between the time spaces, and it will be possible to share, search and display it.

The GIP has been developed to use "Point and Click" navigation to navigate around the site. Efforts will be made to add as many as possible information related to Ganga, as and when it becomes available.

#### 4.2 Thin Web Client Architecture

The GIP has been developed using 'Thin Client Architecture'. This architecture supports GIP's presentations to use a standard web browser physically located at the client node. Designing the GIP to be a browser-based application, supports it to be able to leverage the emerging technologies of the Internet. Beginning with the GIP startup page, each interaction with the system returns an HTML page. This page serves as the browser's instructions on how to render the text and graphics displayed to the user. As a result, the scope of supported client processing is maximized and users could conceivably access the GIP by means of a web browser using Text Transfer Protocol (HTTP) which is the most common protocol for communication between the client's browser and the Web server.

#### **4.3 Thematic Contents**

The main design objective of GIP is to provide a common, integrated, and quantitative geospatial framework for providing the information of Ganga basin over a variety of themes, from national to sub basin level. Its major objective is to explore the contemporary status of Ganga basins that will be affected by the individual and conjunctive impacts of climate variability and change, land cover change, industrialization, pollution, consumptive use of water, and hydraulic modification of river systems.

The themes of developed GIP framework have been divided in to two tool bars, horizontal (shown in Table 1) and vertical (shown in Table 2).

The themes of horizontal tool bar are as follows:

#### 4.3.1 Overview

This is the first theme of GIP which contains the overview of the Ganga basin. Ganga basin has a large geographical region and there is wide range of inter-regional variations in the basin. To accommodate these variations this section contains subsections pertaining to salient features, topography, hydrology with River Line Diagram, soils, agro\_climatic zones, agro\_ecological zones, demography, states and districts, inland navigation etc.

#### 4.3.2 Subbasins

The Ganga Basin contains 18 sub-basins namely Above Ramganga Confluence, Banas, Bhagirathi & Others (Ganga Lower), Chambal – Lower, Chambal – Upper, Damodar, Gandak & Others, Ghaghara, Ghaghara Confluence to Gomti Confluence, Gomti, Kali Sindh & others confluences with Parbati, Kosi, Ranganga, Sone, Tons, Upstream of Gomati Confluence to Muzaffarnagar, Yamuna – Lower, Yamuna – Middle, Yamuna – Upper. The Yamuna Lower sub-basin (15.45%) has the largest percent drainage area of Ganga basin. The subbasins of river Ganga are presented in this theme.

#### 4.3.3 Tributaries

The Ganga and its major tributaries, the Yamuna, the Ramganga and the Ghaghara are the only Himalayan rivers which carry sufficient water all over the year round. Wide flood plains and high banks are the common features in the course of the Ganga and the Yamuna along with slit and clay deposits. The Kali, the Sukhata, the Gomti etc., mark the next zone of tributaries with source in the Bhabar and the Tarai. Most of the streams are perennial with more defined course. From the south the Chambal is the only major tributary joining the main stream, the Ganga. The tributaries of river Ganga are presented in this theme.

#### 4.3.4 Water Resources

The Ganga basin has large number of water resource assets and water bodies which is covered by 11 states and most of its area is covered by Uttar Pradesh (28.02%) and Madhya Pradesh (21.02%) of the total basin area. The other states in embraces of Ganga basin are Rajasthan, Bihar, Jharkhand, Chhattisgarh, West Bengal, Uttarakhand, Haryana, Himachal Pradesh and Delhi. This section contains information about different water resources projects, drinking water projects, irrigation projects and hydropower projects in Ganga basin. It also includes the information related inter basin water transfer, ground water resources (including ground water observation wells, ground water level fluctuations and lithology), Wetlands and Glaciers in the basin.

#### 4.3.5 Water Quality and Environment

The water quality monitoring of the River Ganga and its several tributaries are being done in the basin by the State Pollution Control Boards of Uttarakhand, Uttar Pradesh, Bihar, West Bengal, Haryana, Himachal Pradesh, Rajasthan, Madhya Pradesh, Jharkhand, Central Water Commission, Central Ground Water Board and Central Pollution Control Board. The information related to observations of water quality is categorized in two sections, the surface water quality and ground water quality. Surface water quality is measure by Central Water Commission and Central Pollution Control Board whereas the ground water quality is measured by Central Ground Water Board, Central Pollution Control Board and other state departments. This section provides the information about the water quality in the basin. It also provides information about environment and ecology of the basin.

#### 4.3.6 Climate

The tropical zones and subtropical temperature zones are most predominant in the entire Ganga basin. The hydrologic cycle in the Ganga basin is governed by the southwest monsoon. This theme contains the quantitative information about the climate of the Ganga basin. It includes the information about rainfall including annual precipitation, temperature and evaporation etc.

#### 4.3.7 Thematic Maps

This is one of the most important themes of the system. It contains links to various maps, which can be interpreted visually. These maps are essential for planning and designing of any developmental activity or water resources projects in the Ganga basin. Although more detailed maps are necessary for detailed project report (DPR) preparation, the maps of this section can be used for preliminary analysis and feasibility report preparation.

**Table 1: Different Themes of GIP** 

| Overview                           | Subbasins                | Tributaries                   | Water Resources                         | Water Quality and                   | Climate                         | Thematic Maps                                   |
|------------------------------------|--------------------------|-------------------------------|---|-------------------------------------|---------------------------------|---|
|                                    |                          |                               |   | Environment                         |                                 |   |
| • Salient Features                 | Above Ramganga           | • Ajay                        | Water Resources                         | • River Water                       | <ul> <li>Rainfall</li> </ul>    | Agro_Climatic Zones                             |
| <ul><li>Topography</li></ul>       | Confluence               | • Banganga                    | Projects                                | Quality                             | ➤ Annual                        | <ul> <li>Agro-Ecological Zones</li> </ul>       |
| <ul> <li>Hydrology with</li> </ul> | •Banas                   | • Chambal                     | <ul> <li>Drinking Water</li> </ul>      | <ul> <li>Ground Water</li> </ul>    | Precipitation                   | <ul> <li>Annual Average Rainfall</li> </ul>     |
| River Line                         | •Bhagirathi & Others     | • Damodar                     | Projects                                | Quality                             | <ul> <li>Temperature</li> </ul> | <ul> <li>Command Areas &amp; Canal</li> </ul>   |
| Diagram                            | (Ganga Lower)            | • Gandak                      | <ul> <li>Irrigation Projects</li> </ul> | <ul> <li>Environment and</li> </ul> | <ul> <li>Evaporation</li> </ul> | Network   |
| • Soils                            | •Chambal – Lower         | • Ghaghara                    | <ul> <li>Hydropower</li> </ul>          | Ecology                             |                                 | <ul> <li>Drainage &amp; Subbasins</li> </ul>    |
| <ul> <li>Agro_Climatic</li> </ul>  | •Chambal – Upper         | • Gomti                       | Projects                                |                                     |                                 | Elevation Zones                                 |
| Zones                              | •Damodar, Gandak &       | • Hindon                      | <ul> <li>Interbasin Water</li> </ul>    |                                     |                                 | <ul> <li>Ganga Basin Map</li> </ul>             |
| • Agro_Ecological                  | Others                   | • Kali                        | Transfer                                |                                     |                                 | Ground Water Level Fluctuations                 |
| Zones                              | •Ghaghara                | • Karamnasa                   | <ul> <li>Ground Water</li> </ul>        |                                     |                                 | Ground Water Observation Wells                  |
| <ul> <li>Demography</li> </ul>     | •Ghaghara Confluence to  | • Ken & Betwa                 | Resources                               |                                     |                                 | Index Map                                       |
| <ul> <li>States and</li> </ul>     | Gomti Confluence         | • Kosi                        | ➤ Ground Water                          |                                     |                                 | <ul> <li>Interbasin Transfer</li> </ul>         |
| Districts                          | •Gomti                   | • Mahananda                   | Observation Wells                       |                                     |                                 | • Landuse / Landcover                           |
| • Inland                           | •Kali Singh & others     | <ul> <li>Mayurakhi</li> </ul> | ➤ Ground Water                          |                                     |                                 | <ul> <li>Litholog Well Locations</li> </ul>     |
| Navigation                         | confluences with Parbati | • Punpun                      | Level Fluctuations                      |                                     |                                 | Hydrometeorological Stations                    |
|                                    | •Kosi                    | • Ramganga                    | <b>≻</b> Lithology                      |                                     |                                 | Population Density                              |
|                                    | •Ramganga                | • Sindh                       | • Wetlands                              |                                     |                                 | Structures & Projects                           |
|                                    | •Sone                    | • Sone                        | <ul> <li>Glaciers</li> </ul>            |                                     |                                 | Satellite Imagery                               |
|                                    | •Tons                    | • Tons                        |   |                                     |                                 | Soil Erosion                                    |
|                                    | •Upstream of Gomati      | • Yamuna                      |   |                                     |                                 | Soil Productivity                               |
|                                    | Confluence to            |                               |   |                                     |                                 | Soil Slopes                                     |
|                                    | Muzaffarnagar            |                               |   |                                     |                                 | Soil Texture                                    |
|                                    | •Yamuna – Lower          |                               |   |                                     |                                 | Water Tourism Sites                             |
|                                    | •Yamuna – Middle         |                               |   |                                     |                                 | <ul> <li>Inland Navigation Waterways</li> </ul> |
|                                    | •Yamuna - Upper          |                               |   |                                     |                                 |   |

**Table 2: Other Important Themes of GIP** 

#### Organisations

#### Publication

- Books
- Book Chapters
- Technical Reports
- Technical Notes
- Project Reports
- Case Studies
- Research Papers in Journals
- Research Papers in Conferences

#### Spatial Data

- Canal
- Gauge Locations (CWC)
- Dam Locations
- Hydropower Projects
- Irrigation Projects
- River Network
- Well Locations

#### Treaties with Neighbouring Countries

- Mahakali Treaty between India and Nepal
- Ganga Treaty between India and Bangladesh

Culture and Mythologies

**Tourist Attractions** 

Nirmal Dhara - Aviral Dhara : Dos & Don'ts

Ganga for Kids

Search

The themes of verticle tool bar are as follows:

#### 4.3.8 Organisations

This section provides a list of organization working on Ganga basin including government as well as NGOs. The hyperlinks have also been provided, to the extent possible, so that the website of that organization can be accessed directly.

#### 4.3.9 Publication

Recognizing the multi-sectoral, multi-dimensional and multi-stakeholder nature of information in the Ganga basin, various publications on river Ganga including book titles, book chapters, profiles of the districts in Ganga basin, statistical handbooks of the districts in Ganga basin, industrial profiles of the districts in Ganga basin, census handbooks of the districts in Ganga basin, reports, journal papers, conference papers, thesis etc. from various sources have been collected and presented here. The contribution of National Institute of Hydrology on Ganga basin has also been included.

#### 4.3.10 Spatial Data

This section provides the information about the Ganga basin in spatial form. The information includes canal, gauge locations (CWC), dam locations, hydropower projects, irrigation projects, river network and well locations in the basin. When the user selects a particular object, the tablular information related to that object is displayed.

#### 4.3.11 <u>Treaties with Neighbouring Countries</u>

Some Ganga related treaties have been signed in the past and water related disputes have been arisen like Mahakali Treaty between India and Nepal and Ganga Treaty between India and Bangladesh. The details of these treaties and resolution disputes are provided in this system.

#### 4.3.12 Culture and Mythologies

Ancient literature such as *The Vedas* and *The Upanisads* also provide some meaningful information about weather prediction, drainage, water use etc. To make the user aware of the ancient ways and practices related to Ganga the system includes a section for it covering ancient literature, cultural practices, religious scriptures etc.

#### 4.3.13 Tourist Attractions

The Ganga basin has diverse variety of tourist stations like the glaciers, hill stations, mountains/peaks, caves, national parks, forts and other major tourist locations. Many of them are of religious importance. The information about the tourist attractions in Ganga basin has been given in this section.

#### 4.3.14 Nirmal Dhara – Aviral Dhara : Dos and Don'ts

Indian government is putting more emphasize on restoring the rivers into 'Nirmal' and 'Aviral' including river Ganga. The government has launched the ambitious 'Namami Gange' an Integrated Ganga Conservation Mission with activities related with conservation

and rejuvenation of the river Ganga. This section provides some important tips to make the river Ganga 'Nirmal' with continuous flow. Some tips have been provided in Hindi also.

#### 4.3.15 Ganga for Kids

The information about Ganga river from kids point of view has been provided in this section.

#### 4.3.16 Search

Keyword based search facility has been provided in GIP to help the user locate the information across various sections by using keywords.

#### 4.3.17 Photo Gallery

This section contains photographs related to Ganga river.

#### 4.3.18 Contact Us

This section provides email address and phone number of the site administrator so that the users can contact him.

#### 5.0 SOME OF THE RESULTS

Some of the screen shots of the portal are shown in fig.3 to fig.12 below:

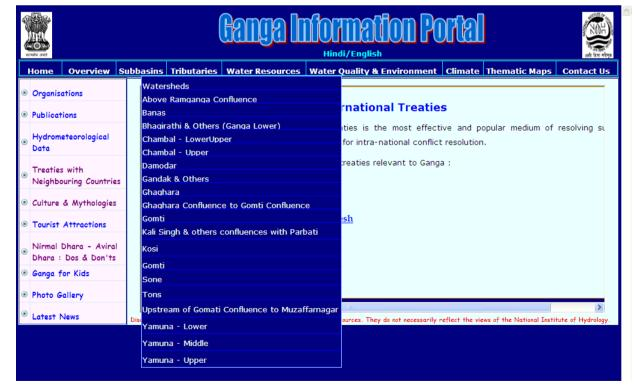


Fig.3: Subbasins of Ganga Basin

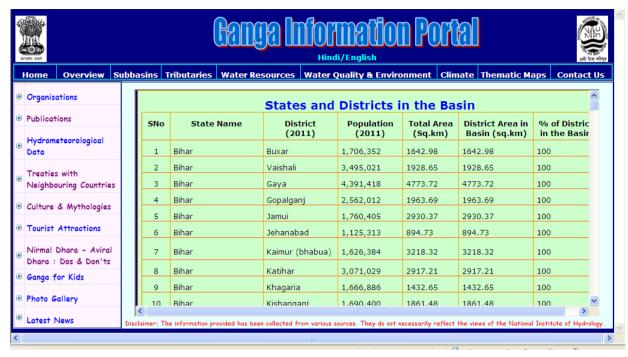


Fig. 4: Details of States and Districts in Ganga Basin

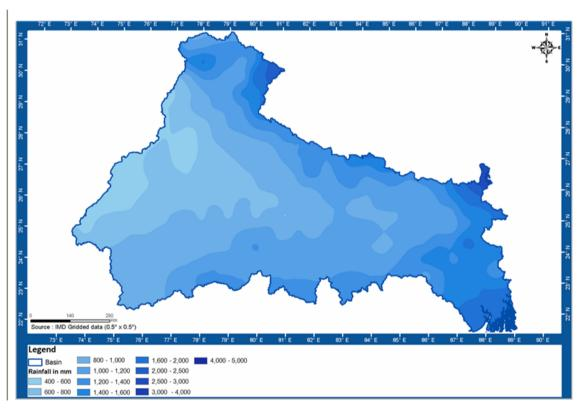


Fig. 5: Annual Average Rainfall Map of Ganga Basin

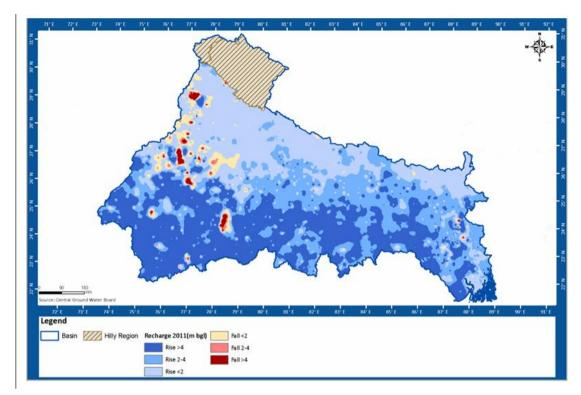


Fig. 6: Ground Water Level Fluctuations in Ganga Basin



Fig 7: Information for Maintaining Nirmal and Aviral Dhara of Ganga

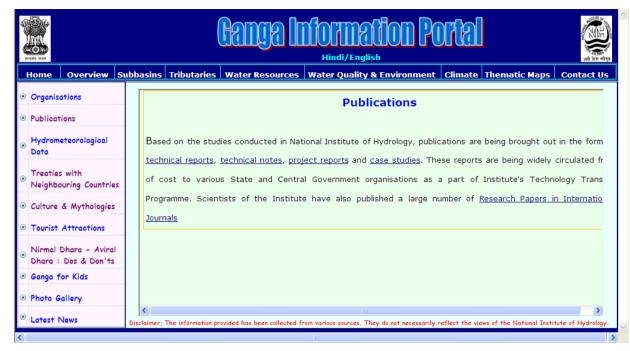


Fig 8: Information about Publications related to Ganga



Fig 9: List of Papers Published related to Ganga

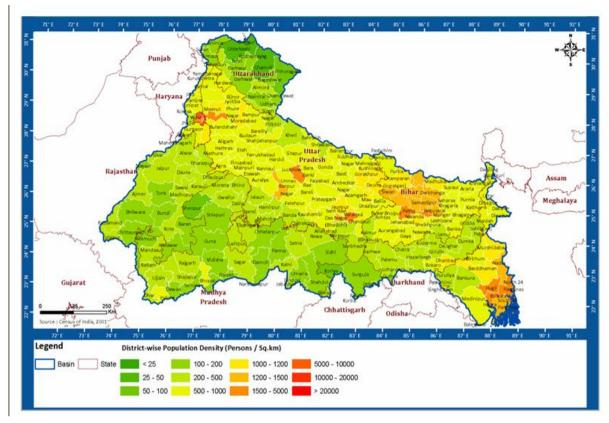


Fig.10: Population Density in Ganga Basin

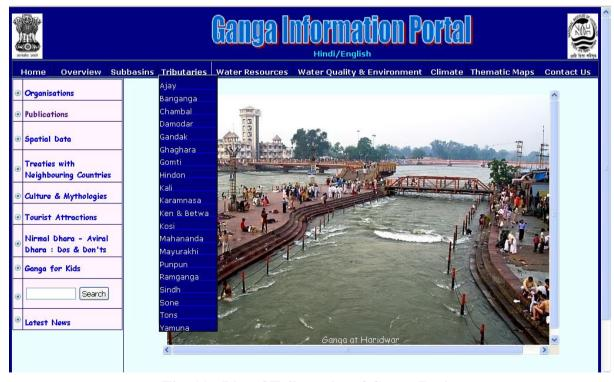


Fig. 11: List of Tributaries of Ganga Basin



Fig 12: List of Reports Published related to Ganga

The system has been hosted on the website of the Institute (www.nihroorkee.gov.in).

#### 6.0 CONCLUSION

GIP included various types of information on river Ganga from various sources for disseminating it to the users so they may benefit from it. The common man can have an overview of the river Ganga along with the maps on various themes. He will have the benefit of having the access to all the information pertaining to whole of the Ganga basin in one place and presented in a simple form.

The GIP offers a summary of information related to Ganga River enhanced with tables and figures. It includes Ganga basin / sub-basin level thematic maps and related information, with themes such as topography, river sub basins, climate, water resources utilization, thematic maps and water facts etc.. The contents of the system and its presentation are useful for meeting the information demand expressed through the different areas of public interest including research, education etc. The GIP provides tools for rapid retrieval of tabular and thematic data using "Point and Click" navigation to navigate around the site. The GIP has an enhanced graphical user interface accessible via the World Wide Web. The web pages are being served from open source web servers, eliminating the need for licensing any proprietary web-server software for deploying the system outside. The information and its graphics retrieval / display mechanism have been developed using standard non-proprietary

web building and data access tools. These tools are fully W3C compliant compatible with Netscape Navigator and Internet Explorer and include coding in HTML and JavaScript.

The GIP will support quick and timely access of the information related to Ganga, anytime and from any part of the world. It will provide larger access to the information related to Ganga in a more structured manner. It is hoped that the system will be helpful for the users working in the area of research, conservation and management of Ganga. This type of system at the national/State level would be immense helpful.

#### REFERENCES

- Bower, M. and Robinson, M.,(1997), "Web Programming Languages Sourcebook", John Wiley & Sons, Inc.
- Dyson, P. (1996), An Introduction to World Wide Web, Mastering Internet Information Server, Peter Dyson, BPB Publications, New Delhi.
- Educational portals: A way to get an integrated, user –centric university information system by Marko Bajec (University of Ljubljana, Slovenia).
- Ganga River Basin Environment Management Plan: Interim Report, Consortium of 7 "Indian Institute of Technology"s, Aug 2013.
- Hall, P. 1996, Distance Education and Electronic Net Working, Information Technology for Development, 7(2), IDRC Canada.
- India-Water Resources Information System: www.india-wris.nrsc.gov.in
- <a href="http://www.w3.org">http://www.w3.org</a> access on 24.05.2015
- Molkenthin F., Hinkelmann H., Lindenmaier F. and Zehe E., Web-Based Information System for Multi-Scale Physical State Variables, Water Resources Management and Hydroinformatics, 7th International Conference on Hydroinformatics, HIC 2006, Nice, France.
- Sharad K. Jain, Pushpendra K. Agarwal and Vijay P. Singh (2007). Hydrology and Water Resources of India, Springer, The Netherlands, pp. 336-406.
- Web Portals: The new gateways to internet information and services by Arthur Tatnall (Victoria University, Australia).
- http://wrmin.nic.in/writereaddata/GRBEMPInterimReport.pdf accessed on 20.03.2016

# **Details of Thesis on Ganga Basin**

| S.No | Institutions  | No.of  |
|------|---|--------|
|      |   | Thesis |
| 1.   | Agriculture and Mechanical University, Texas, United State of | 01     |
|      | America   |        |
| 2.   | Acharya Nagarjuna University, Guntur, Andhra Pradesh          | 01     |
| 3.   | Aligarh Muslim University, Aligarh, Uttar Pradesh             | 102    |
| 4.   | Ambedkar Bihar University, Muzaffarpur, Bihar                 | 03     |
| 5.   | Amity University, Noida, Uttar Pradesh                        | 01     |
| 6.   | Andhra University, Visakhapatanam, Andhra Pradesh             | 01     |
| 7.   | Annamalai University, Tamil Nadu                              | 01     |
| 8.   | Banaras Hindu University, Varanasi, Uttar Pradesh             | 45     |
| 9.   | Baraktullah Vishwavidyalaya, Bhopal, Madhya Pradesh           | 01     |
| 10.  | Berhampur University, Berhampur, Odisha                       | 03     |
| 11.  | Berulal Patidar Government Post Graduate College, Devi Ahilya | 01     |
|      | Vishwavidyalaya, Indore, Madhya Pradesh                       |        |
| 12.  | Bidhan Chandra Krishi Vishwavidyalaya, Mohanpur, Nadia,       | 02     |
|      | West Bengal   |        |
| 13.  | Bihar Agricultural College, Bhagalpur, Bihar                  | 01     |
| 14.  | Bundelkhand University, Jhansi, Uttar Pradesh                 | 05     |
| 15.  | Central European University, Budapest, Hungray                | 01     |
| 16.  | Chandra Shekar Azad University of Agriculture and             | 08     |
|      | Technology, Kanpur, Uttar Pradesh                             |        |
| 17.  | Chaudhary Charan Signh University, Meerut, Uttar Pradesh      | 13     |
| 18.  | Chaudhary Sarwan Kumar Himachal Pradesh Krishi                | 01     |
|      | Vishvavidyalaya, Palampur, Himachal Pradesh                   |        |
| 19.  | Chaudhry Charan Sing Haryana Agricultural University, Hisar,  | 12     |
|      | Haryana   |        |
| 20.  | Chhatrpati Shahu Ji Maharaj University, Kanpur, Uttar Pradesh | 09     |
| 21.  | Clemson University, Clemson, South Carolina                   | 01     |
| 22.  | Cochin University of Science and Technology, Kerala           | 02     |
| 23.  | College of Agriculture Udaipur, Rajasthan                     | 06     |
| 24.  | Dayanand Anglo Vedic Post Graduate College, Dehradun,         | 01     |
|      | Uttrakhand  |        |
| 25.  | Deccan College, Pune, Maharashtra                             | 03     |
| 26.  | Dayalbagh Educational Institute, Deemed University, Agra,     | 04     |

|     | Uttar Pradesh   |    |
|-----|---|----|
| 27. | Deendayal Upadhyay Gorakhpur University, Gorakhpur, Uttar<br>Padesh | 03 |
| 28. | Delft University of Technology, Netherlands                         | 02 |
| 29. | Dr. Bhimrao Ambedkar University, Agra, Uttar Pradesh                | 10 |
| 30. | Dr. Harisingh Gour Vishwavidyalaya, Madhya Pradesh                  | 01 |
| 31. | Dr. Ram Manohar Lohia Awadh University, Faizabad, Uttar             | 01 |
|     | Pradesh   |    |
| 32. | Dr. Yashwanth Singh Parmar University of Horticulture and           | 06 |
|     | Forestry, Solan, Himachal Pradesh                                   |    |
| 33. | Durham University, England  | 02 |
| 34. | Environmental Engineering National Institute of Technology,         | 01 |
|     | Darbhanga, Bihar  |    |
| 35. | Erasmus University Rotterdam, Netherlands                           | 01 |
| 36. | Faculty of Science Dayalbagh Educational Institute, Agra, Uttar     | 01 |
|     | Pradesh   |    |
| 37. | Forest Research Institute, Dehradun, Uttrakhand                     | 04 |
| 38. | Freie University, Berlin, Germany                                   | 03 |
| 39. | Georgia Institute of Technology, Atlanta, Georgia                   | 01 |
| 40. | Govind Ballabh Pant University of Agricultural and Technology,      | 23 |
|     | Pantnagar, Uttrakhand   |    |
| 41. | Graphic Era University, Dehradun, Uttrakhand                        | 03 |
| 42. | Sardar krushinagar Dantiwada Agricultural University, Gujarat       | 01 |
| 43. | Gujarat University, Ahmedabad, Gujarat                              | 03 |
| 44. | Guru Ghasidas University, Bilaspur, Chhattisgarh                    | 02 |
| 45. | Guru Gobind Singh Indraprastha University, Delhi                    | 01 |
| 46. | Hemwati Nandan Bahuguna Garhwal University, Srinagar,               | 24 |
|     | Uttrakhand  |    |
| 47. | Himachal Pradesh University, Shimla, Himachal Pradesh               | 01 |
| 48. | Indian Institute of Engineering, Science and Technology,            | 01 |
|     | Shibpur, West Bengal  |    |
| 49. | Inspiration Innovation Synergy University, Jaipur, Rajasthan        | 03 |
| 50. | Indian Institute of Technology, Kharagpur                           | 01 |
| 51. | Illinois Institute of Technology, Illinois, Chicago                 | 01 |
| 52. | Imperial College, London, England                                   | 01 |
| 53. | Indian Agricultural Research Institute, New Delhi                   | 24 |
| 54. | Indian Institue of Technology, Bhopal, Madhya Pradesh               | 01 |
| 55. | Indian Institute of Remote Sensing Dehradun, Uttrakhand             | 39 |

| 56. | Indian Institute of Technology, Delhi                         | 16  |
|-----|---|-----|
| 57. | Indian Institute of technology, Guwahati                      | 03  |
| 58. | Indian Institute of Technology, Kanpur                        | 101 |
| 59. | Indian Institute of Technology, Roorkee                       | 873 |
| 60. | Indian Veterinary Research Institute, Bareilly, Uttar Pradesh | 01  |
| 61. | Indira Gandhi Agricultural University, Raipur, Chhattisgarh   | 04  |
| 62. | Institute of Technology and Management University, Gurgaon,   | 01  |
|     | Haryana   |     |
| 63. | International Institute for Geo-Information Science and Earth | 04  |
|     | Observation Enschede, Netherland                              |     |
| 64. | Jadavpur University, Kolkata, West Bengal                     | 01  |
| 65. | Jamia Milia Islamia, New Delhi                                | 06  |
| 66. | Jawaharlal Nehru Technological University, Hyderabad          | 02  |
| 67. | Jawaharlal Nehru University, Delhi                            | 68  |
| 68. | Krishi Naresh Goverment Post Graduate College, Gyanpur,       | 01  |
|     | Uttar Pradesh   |     |
| 69. | Kalyani University, Nadia, West Bengal                        | 01  |
| 70. | Kansas State University, Manhattan, United State              | 02  |
| 71. | Karnatak University, Dharwad, Karnataka                       | 03  |
| 72. | King's College, London  | 01  |
| 73. | Kumaun University, Nainital, uttrakhand                       | 18  |
| 74. | Kurukshetra University, Kurukshetra, Haryana                  | 01  |
| 75. | Lalit Narayan Mithila University, Darbhangha, Bihar           | 01  |
| 76. | Maharaja Savajirao University of Baroda, Gujrat               | 05  |
| 77. | Maharana Pratap University of Agriculture and Technology,     | 27  |
|     | Udaipur, Rajasthan  |     |
| 78. | Mahatma Jyotiba Phule Rohilkhand University, Bareilly, Uttar  | 09  |
|     | Pradesh   |     |
| 79. | Mardoch University, Western Austrailia                        | 01  |
| 80. | Massachusetts Institue of Technology, Cambridge, United State | 01  |
| 81. | Mohanlal sukhadia University, Udaipur, Rajasthan              | 01  |
| 82. | Narendra Deva University of Agriculture & Technology,         | 01  |
|     | Faizabad, Uttar Pradesh                                       |     |
| 83. | National Centre for Biological Sciences, Tata Institute of    | 01  |
|     | Fundamental Research, Bangalore, Karnataka                    |     |
| 84. | National Institute of Technology, Rourkela                    | 07  |
| 85. | Oregon State University, Corvallis, United State              | 01  |
| 86. | Pandit Ravishankar Shukla University, Raipur, Uttar Pradesh   | 02  |

| 87.  | Patna University, Bihar  | 02 |
|------|--|----|
| 88.  | Presidency University Kolkata, West Bengal                     | 01 |
| 89.  | Pandit Jawaharlal Nehru Post Graduate College, University of   | 03 |
|      | Bhundelkhand, Uttar Pradesh                                    |    |
| 90.  | Rajarshi Tondon Open University, Allahabad, Uttar Pradesh      | 01 |
| 91.  | Rajasthan Agriculture University, Bikaner, Rajasthan           | 01 |
| 92.  | Rajendra Agricultural University, Samastipur, Bihar            | 02 |
| 93.  | Sam Higginbottom Institute of Agriculture Technology and       | 02 |
|      | Sciences, Allahabad, Uttar Pradesh                             |    |
| 94.  | Sambalpur University, Sambalpur                                | 01 |
| 95.  | Shivaji University, Kolhapur                                   | 02 |
| 96.  | Shri Jagdish Prasad Jhabarmal Tibrewala University, Jhunjhunu, | 10 |
|      | Rajasthan  |    |
| 97.  | Sobhasaria Group of Institutions, Sikar, Rajasthan             | 01 |
| 98.  | Sree Chaitanya College, Habra                                  | 01 |
| 99.  | Suresh Gyan Vihar Univeristy, Jaipur, Rajasthan                | 01 |
| 100. | Tilak Dhari Post Graduate College, Jaunpur, Uttar Pradesh      | 01 |
| 101. | Tata Institute of Social Science, Mumbai, Maharashtra          | 01 |
| 102. | Tata Institute of Social Sciences, Tuljapur, Maharashtra       | 01 |
| 103. | Texas State University, United State of America                | 01 |
| 104. | The Institution of Engineers, Bangladesh                       | 01 |
| 105. | Tufts University, Medfort                                      | 01 |
| 106. | University of Leiden, Netherlands                              | 02 |
| 107. | University of Allahabad, Allahabad                             | 04 |
| 108. | University of Asia Pacific, Dhaka                              |    |
| 109. | University of Breme, Germany                                   | 01 |
| 110. | University of Burdwan, Burdwan                                 | 12 |
| 111. | University of Calcutta, West Bengal                            | 60 |
| 112. | University of California, San Francisco                        | 01 |
| 113. | University of Canberra, Australia                              | 02 |
| 114. | University of Cologne, Germany                                 | 01 |
| 115. | University of Delaware, Newark                                 | 01 |
| 116. | University of Florida, Florida, United State of America        | 01 |
| 117. | University of Jammu, Jammu                                     | 03 |
| 118. | University of Jena, Germany                                    | 01 |
| 119. | Public University in Lexington, Kentucky                       | 01 |
| 120. | Alpen-Adria-Universität Klagenfurt, Austria                    | 01 |

| 121. | University of Lucknow, Lucknow                            | 12  |
|------|---|-----|
| 122. | Public University in Winnipeg, Canada                     | 02  |
| 123. | National Autonomous University of Mexico, Mexico          | 01  |
| 124. | University of Michigan, Michigan (U.S)                    | 01  |
| 125. | University of Mississippi, United State                   | 01  |
| 126. | University of Mumbai, Maharashtra                         | 01  |
| 127. | University of New Mexico, Albuquerque                     | 01  |
| 128. | University of North Bengal Rajaram Mohupur, West Bengal   | 01  |
| 129. | University of North Texas, Texas, United State of America | 01  |
| 130. | Public University in Potsdam, Germany                     | 01  |
| 131. | Savitribai Phule University, Pune                         | 03  |
| 132. | University of Punjab, Chandigarh                          | 03  |
| 133. | University of Rajasthan, Jaipur                           | 03  |
| 134. | University of Southampton, United Kingdom                 | 02  |
| 135. | University of Twente, Netherlands                         | 06  |
| 136. | University of Western Sydney, Australia                   | 02  |
| 137. | University of Delhi, New Delhi                            | 13  |
| 138. | Veer Bahadur Singh Purvanchal University, Jaunpur         | 126 |
| 139. | Veer Narmad South Gujarat University, Gujrat              | 01  |
| 140. | Vikram University, Ujjain                                 | 01  |
| 141. | Visva Bharati University, Shantiniketan, West Bengal      | 04  |
| 142. | West Bengal University of Animal and Fishery Science,     | 03  |
|      | Kolkata, West Bnegal                                      |     |
| 143. | Wildlife Institute of India, Chandrabani                  | 01  |
| 143. | Wildlife Institute of India, Chandrabani                  | 01  |

### **Details of Books on Ganga Basin**

| S.no | Publishers                                  | No.of |
|------|---|-------|
|      |   | Books |
| 1.   | ABC-CLIO                                    | 01    |
|      | CA 93117 USA                                |       |
| 2.   | ABDO  | 01    |
| 3.   | Abhinav Publications Buldana, India         | 01    |
| 4.   | Abinash                                     | 01    |
| 5.   | Aperture, New York, United State of America | 01    |
| 6.   | APH Publishing Corporation, New Delhi       | 05    |
| 7.   | Archaeological Survey of India, New Delhi   | 01    |
| 8.   | Aryan Books International, Delhi, India     | 02    |

| 9.  | Ashish Publishing House, Delhi, India                            | 04 |
|-----|--|----|
| 10. | B.R. Publishing Corp., Delhi, India                              | 01 |
| 11. | Barrack Pore Central Inland Capture Fisheries Research Institute | 05 |
| 12. | BBC Books, London  | 01 |
| 13. | Bharat Kala Bhavan, Varanasi                                     | 01 |
| 14. | Bharatiya Vidya Bhavan Mumbai, India                             | 01 |
| 15. | Biotech Books Delhi, India                                       | 01 |
| 16. | Books from India or Oscar Publications, Delhi, India             | 01 |
| 17. | Books from India, London in arrangement with Clarion Books       | 01 |
| 18. | Book well Publications, Delhi, India                             | 01 |
| 19. | Cambridge University Press, India                                | 01 |
| 20. | Caxton Press   | 01 |
| 21. | Central Board for the Prevention and Control of Water Pollution, | 04 |
| 22. | New Delhi Central Board of Irrigation and Power, India           | 01 |
| 23. | Central Ground Water Board                                       | 01 |
| 24. | Central Pollution Control Board Delhi                            | 02 |
| 25. | Chapman and Hall, London   | 02 |
| 26. | Child's World United State of America                            | 01 |
| 27. | Concept Publishing Company, Delhi, India                         | 03 |
| 28. | Crabtree Publishing Company, Canada                              | 01 |
| 29. | CRC Press, United States   | 02 |
| 30. | Central Water Comission, Delhi                                   | 01 |
| 31. | Day Bue Publishing   | 01 |
| 32. | Daya Books, Delhi, India   | 03 |
| 33. | Daya Publishing House, New Delhi                                 | 04 |
| 34. | Discovery Publishing House, Delhi, India                         | 01 |
| 35. | Four Winds Press, CA, US   | 01 |
| 36. | Ganga Scientific and Technical Council, Banaras Hindu            | 01 |
|     | University, Varanasi, India                                      |    |
| 37. | GRIN Verlag, Munchen, Germany                                    | 01 |
| 38. | H. Hamilton, United Kingdom                                      | 01 |
| 39. | Har-Anand Publications Delhi, India                              | 01 |
| 40. | Haus Publishing, London  | 01 |
| 41. | Heinemann Library, Portsmouth, NH                                | 01 |
| 42. | Heinemann-Raintree Oxford, UK                                    | 01 |
| 43. | Holy Cow Books   | 01 |
|     |  |    |

| 44. | India Research Press   | 01 |
|-----|--|----|
| 45. | Indian Foundation for Vedic Science (Regd.), Haryana, India      | 01 |
| 46. | Indian Institute of Advanced Study, Shimla, India                | 03 |
| 47. | Inter-India Publications Delhi, India                            | 01 |
| 48. | International Book Distributors, Delhi, India                    | 01 |
| 49. | International Centre for Integrated Mountain Development         | 01 |
|     | Kathmandu, Nepal   |    |
| 50. | International Water Management Institute, Sri Lanka              | 01 |
| 51. | International Water Management Institute                         | 01 |
| 52. | Irrigation Research Institute, Roorkee                           | 01 |
| 53. | ISIS Large Print Books, United Kingdom                           | 01 |
| 54. | I Universe   | 01 |
| 55. | Janhit Foundation, Meerut, India                                 | 01 |
| 56. | John Wiley & Sons, New York, United State of America             | 01 |
| 57. | Kalpaz Publications, Delhi, India                                | 01 |
| 58. | L. Harrison  | 01 |
| 59. | Lakeland Color Press Minneapolis                                 | 01 |
| 60. | LAP Lambert Academic Publishing, Germany                         | 04 |
| 61. | Lucent Books, United State of America                            | 01 |
| 62. | M.D. Publications Private Limited. Delhi, India                  | 01 |
| 63. | Mandala Publishing Group, United State of America                | 01 |
| 64. | Manohar Publication, Delhi, India                                | 01 |
| 65. | Mansell Publication California, United State                     | 01 |
| 66. | Ministry of Environment and Forests, Government of India         | 01 |
| 67. | Ministry of Water Resources                                      | 02 |
| 68. | Mittal Publications, Delhi, India                                | 01 |
| 69. | Motilal Banarsidass Publ. Delhi, India                           | 02 |
| 70. | Munshiram Manoharlal Publishers Private Limited, Delhi, India    | 01 |
| 71. | Narendra Publishing House, New Delhi                             | 01 |
| 72. | National Atlas and Thematic Mapping Organization, Calcutta,      | 01 |
|     | India  |    |
| 73. | National Geographical Society of India, Banaras Hindu University | 01 |
| 74. | New Delhi Primus Books   | 01 |
| 75. | Notion Press, Chennai, India                                     | 01 |
| 76. | Orient Blackswan, Delhi, India                                   | 01 |
| 77. | Orient Longman   | 01 |
| 78. | Other Press, New York, United State of America                   | 01 |

| 79.  | Oxford University Press, New Delhi                            | 01 |
|------|---|----|
| 80.  | Oxford University Press                                       | 02 |
| 81.  | Palgrave Macmillan, US  | 01 |
| 82.  | Penguin Books, London   | 01 |
| 83.  | Penguin Books India Pvt. Ltd. Gurgaon, India                  | 01 |
| 84.  | Perennial Press   | 01 |
| 85.  | Pilgrims Publishing, Varanasi, India                          | 01 |
| 86.  | Presbyterian Publication Committee, London                    | 01 |
| 87.  | Printed for Private circulation, London                       | 01 |
| 88.  | Publicity Committee Satlok Ashram, Barwala, Haryana, India.   | 01 |
| 89.  | Raintree Houndmills, Basingstoke, Hampshire                   | 01 |
| 90.  | Random House Publishers India Pvt. Limited, Gurgaon, India    | 01 |
| 91.  | Ratna Sagar, Delhi, India                                     | 01 |
| 92.  | Republic of Sri Lanka, Ministry of Irrigation, Power, and     | 01 |
|      | Highways, Mahaweli Development Board                          |    |
| 93.  | Rupa & Company, Delhi, India                                  | 02 |
| 94.  | Sahitya Bhawan, Agra, India                                   | 01 |
| 95.  | Sare Manager of Publications, Delhi                           | 01 |
| 96.  | Sharada Publishing House, Delhi                               | 01 |
| 97.  | Shimla  | 01 |
| 98.  | Shree Kala Prakashan, Delhi, India                            | 01 |
| 99.  | Shree Publishers, India                                       | 01 |
| 100. | Simon and Schuster  | 01 |
| 101. | Springer International Publishing, New York, United State     | 02 |
| 102. | Springer Science and Business Media, Berlin, Germany          | 02 |
| 103. | Springer, Netherlands   | 01 |
| 104. | St Martin' Press, New York, USA                               | 01 |
| 105. | Steven Simpson Natural History Books, Hingham, UK             | 01 |
| 106. | Supdt Goverment Printing, Calcutta                            | 01 |
| 107. | Tara Book Agency Varanasi, India                              | 01 |
| 108. | Thames & Hudson, London                                       | 01 |
| 109. | The Ganga Research Center, Banaras Hindu University, Varanasi | 01 |
| 110. | The perennial Press, Hongkong                                 | 01 |
| 111. | Thomson Learning, United State                                | 01 |
| 112. | Universities Press Hyderabad, India                           | 01 |
| 113. | University of Calcutta, India                                 | 01 |
| 114. | University of California Press, USA                           | 02 |
|      |   |    |

| 115. | Vikas  | 01 |
|------|--|----|
| 116. | Vikas Publishing House Delhi, India                      | 01 |
| 117. | Vitasta Publication, Delhi, India                        | 01 |
| 118. | Wayland Books, London                                    | 01 |
| 119. | Wayland Publishers Limited, London                       | 02 |
| 120. | Wisdom Publications Somerville, United State of America  | 01 |
| 121. | World Almanac Library, New York, United State of America | 01 |
| 122. | Zoological Survey of India, Calcutta                     | 02 |
| 123. | साहित्य भण्डार, इलाहाबाद, भारत                           | 01 |

# Details of Census Handbook of Districts in Ganga Basin

| S.No | Organisation  | No. of |
|------|---|--------|
|      |   | Books  |
| 1.   | Directorate of Census Operations, Madhya Pradesh                | 38     |
| 2.   | Directorate of Census Operations, Bihar                         | 39     |
| 3.   | Directorate of Census Operations, Chhattisgarh                  | 06     |
| 4.   | Directorate of Census Operations, Haryana                       | 14     |
| 5.   | Directorate of Census Operations, Himachal Pradesh              | 05     |
| 6.   | Directorate of Census Operations, Jharkhand                     | 20     |
| 7.   | Directorate of Census Operations, Rajasthan                     | 22     |
| 8.   | Directorate of Census Operations, Uttar Pradesh                 | 70     |
| 9.   | Directorate of Census Operations, Uttrakhand                    | 13     |
| 10.  | Directorate of Census Operations, West Bengal                   | 18     |
| 11.  | Directorate of Economics and Statistics, Government of National | 01     |
|      | Capital Territory of Delhi                                      |        |
| 12.  | Planning Department, Himachal Pradesh                           | 01     |

### **Details of District Industrial Profile on Ganga Basin**

| S. No | Organization  | No. of     |
|-------|---|------------|
|       |   | Industrial |
|       |   | Profile    |
| 1.    | Government of Bihar, Government of India Ministry of Micro  | 37         |
|       | Small and Medium Enterprises                                |            |
| 2.    | Government of Chhattisgarh, Government of India Ministry of | 06         |
|       | Micro Small and Medium Enterprises                          | 00         |
| 3.    | Government of Delhi, Government of India Ministry of Micro  | 01         |
|       | Small and Medium Enterprises                                | U1         |

| 4.  | Government of Himachal Pradesh, Government of India Ministry | 04  |
|-----|--|-----|
|     | of Micro Small and Medium Enterprises                        | 01  |
| 5.  | Government of Haryana, Government of India Ministry of Micro | 14  |
|     | Small and Medium Enterprises                                 | 14  |
| 6.  | Government of Jharkhand, Government of India Ministry of     | 20  |
|     | Micro Small and Medium Enterprises                           | 20  |
| 7.  | Government of Madhya Pradesh, Government of India Ministry   | 71  |
|     | of Micro Small and Medium Enterprises                        | 71  |
| 8.  | Government of Rajasthan, Government of India Ministry of     | 32  |
|     | Micro Small and Medium Enterprises                           | 32  |
| 9.  | Government of Uttrakhand, Government of India Ministry of    | 1.5 |
|     | Micro Small and Medium Enterprises                           | 15  |
| 10. | Government of Uttar Pradesh, Government of India Ministry of | 70  |
|     | Micro Small and Medium Enterprises                           | 78  |
| 11. | Government of West Bengal, Government of India Ministry of   | 10  |
|     | Micro Small and Medium Enterprises                           | 19  |
|     |  |     |

# **Details of Districts of Ganga Basin**

| S .No | Organization   | No. of |
|-------|--|--------|
|       |  | Glance |
| 1.    | Central Ground Water Board, Ministry of Water Resources (Govt. | 08     |
|       | of India), Mid-Eastern Region, Patna                           |        |
| 2.    | Central Ground Water Board, Ministry of Water Resources,       | 03     |
|       | Government of India  |        |
| 3.    | Department of Tourism & District Administration, Alwar         | 01     |
| 4.    | Department of Tourism & District Administration                | 01     |
| 5.    | District Administration of Buxar, State Government of Bihar    | 01     |
| 6.    | District Administration, Bilaspur, Chhattisgarh                | 01     |
| 7.    | District Administration, Dholpur (Rajasthan)                   | 01     |
| 8.    | District Planning And Monitoring Cell Collect orate, Vaishali  | 01     |
| 9.    | Government of India, Ministry of Water Resources, Central      | 35     |
|       | Ground Water Board   |        |
| 10.   | Government of NCT of Delhi                                     | 03     |
| 11.   | Government of West Bengal                                      | 05     |
| 12.   | Haryana Tourism  | 10     |
| 13.   | Department of Economics and Statistics, Government of          | 01     |
|       | Himachal Pradesh   |        |
| 14.   | Madhya Pradesh Jan Abhiyan Parishad                            | 12     |

| Central Region, Government of India  16. Madhya Pradesh Audyogik Kendra Vikas Nigam Limitted  17. National Informatics Center, Madhya Pradesh  18. National Informatics Centre 91  19. National Informatics Centre, Bhojpur  20. National Informatics Centre, Rohtas  21. National Informatics Centre Bihar State Centre, Bihar  22. National Informatics Centre District Unit, Aurangabad (Bihar)  23. National Informatics Centre District Unit, Banka (Bihar)  24. National Informatics Centre District Unit, Dumka, Jharkhand  25. National Informatics Centre District Unit, Dumka, Jharkhand  26. National Informatics Centre Bihar 101  27. National Informatics Centre State Centre, Bihar 101  28. National Informatics Centre State Centre, Bihar 101  29. National Informatics Centre State Centre, Bihar 101  30. National Informatics Centre, District Unit, Khagaria, Bihar 101  31. National Informatics Centre, District Unit, Yamuna Nagar 101  32. National Informatics Centre, East Champaran District 101  33. National Informatics Centre, Gaya District 101  34. National Informatics Centre, Gopalganj District 101  35. National Informatics Centre, Jammui District 101  36. National Informatics Centre, Jammui District 101  37. National Informatics Centre, Jammui District 101  38. National Informatics Centre, Jammui District 101  39. National Informatics Centre, Jammui District 101  31. National Informatics Centre, Jammui District 101  32. National Informatics Centre, Jammui District 101  33. National Informatics Centre, Jammui District 101  34. National Informatics Centre, Jammui District 101  35. National Informatics Centre, Jammui District 101  36. National Informatics Centre, Jammui District 101  37. National Informatics Centre, Kaimur District 101  38. National Informatics Centre, Satna (M.P.) 101  40. National Informatics Centre, Satna (M.P.) 101  41. National Informatics Centre, Satna (M.P.) 101  42. National Informatics Centre, Satna (M.P.) 101  43. National Informatics Centre, Satna (M.P.) 101  44. Rajasthan Government 101  45. Shambhavi | 15. | Ministry of Water Resources, Central Ground Water Board, North | 01 |
|--|-----|--|----|
| 17. National Informatics Centre, Madhya Pradesh  18. National Informatics Centre  19. National Informatics Centre, Bhojpur  20. National Informatics Centre, Rohtas  21. National Informatics Centre Bihar State Centre, Bihar  22. National Informatics Centre District Unit, Aurangabad (Bihar)  23. National Informatics Centre District Unit, Banka (Bihar)  24. National Informatics Centre District Unit, Dumka, Jharkhand  25. National Informatics Centre District Unit, Dumka, Jharkhand  26. National Informatics Centre Bihar State Centre  27. National Informatics Centre State Centre, Bihar  28. National Informatics Centre State Centre, Chhattisgarh  29. National Informatics Centre, Arwal District, Bihar  29. National Informatics Centre, District Unit, Khagaria, Bihar  30. National Informatics Centre, District Unit, Yamuna Nagar  31. National Informatics Centre, Gaya District  32. National Informatics Centre, Gaya District  33. National Informatics Centre, Gaya District  34. National Informatics Centre, Haryana  35. National Informatics Centre, Haryana  36. National Informatics Centre, Jharkhand  37. National Informatics Centre, Jharkhand  38. National Informatics Centre, Kaimur District  39. National Informatics Centre, Kaimur District  30. National Informatics Centre, Kaimur District  31. National Informatics Centre, Kaimur District  32. National Informatics Centre, Kaimur District  33. National Informatics Centre, Kaimur District  34. National Informatics Centre, Sata (M.P.)  39. National Informatics Centre, Sata (M.P.)  40. National Informatics Centre, Sata (M.P.)  41. National Informatics Centre, Shahdol  42. National Informatics Centre, Shahdol  43. National Informatics Centre, Janabad District  44. Rajasthan Government  45. Shambhavi-Hotels  46. State Institute of Disaster Management  47. TCSL In Cooperation With NIC & JAPIT Validation HTML5  48. Tourism Department, Government Of Jharkhand  02   |     | Central Region, Government of India                            |    |
| 18. National Informatics Centre, Bhojpur  19. National Informatics Centre, Bhojpur  20. National Informatics Centre, Rohtas  21. National Informatics Centre Bihar State Centre, Bihar  22. National Informatics Centre District Unit, Aurangabad (Bihar)  23. National Informatics Centre District Unit, Banka (Bihar)  24. National Informatics Centre District Unit, Dumka, Jharkhand  25. National Informatics Centre District Unit, Dumka, Jharkhand  26. National Informatics Centre Haryana State Centre  27. National Informatics Centre State Centre, Bihar  28. National Informatics Centre, Arwal District, Bihar  29. National Informatics Centre, District Unit, Khagaria, Bihar  30. National Informatics Centre, District Unit, Yamuna Nagar  31. National Informatics Centre, East Champaran District  32. National Informatics Centre, Gaya District  33. National Informatics Centre, Gopalganj District  34. National Informatics Centre, Haryana  35. National Informatics Centre, Jharkhand  37. National Informatics Centre, Jammui District  38. National Informatics Centre, Kaimur District  39. National Informatics Centre, Kaimur District  40. National Informatics Centre, Kaimur District  40. National Informatics Centre, Sana (M.P.)  41. National Informatics Centre, Sana (M.P.)  42. National Informatics Centre, Sana (M.P.)  43. National Informatics Centre, Sana (M.P.)  44. National Informatics Centre, Jhanabad District  43. National Informatics Centre, Jhanabad District  44. National Informatics Centre, Jhanabad District  45. Shambhavi-Hotels  46. State Institute of Disaster Management  47. TCSL In Cooperation With NIC & JAPIT Validation HTML5  48. Tourism Department, Government Of Jharkhand  29. Tourism Department, Government Of Jharkhand  | 16. | Madhya Pradesh Audyogik Kendra Vikas Nigam Limitted            | 01 |
| 19. National Informatics Centre, Bhojpur 20. National Informatics Centre, Rohtas 21. National Informatics Centre Bihar State Centre, Bihar 22. National Informatics Centre District Unit, Aurangabad (Bihar) 23. National Informatics Centre District Unit, Banka (Bihar) 24. National Informatics Centre District Unit, Dumka, Jharkhand 25. National Informatics Centre Bihar 26. National Informatics Centre State Centre, Bihar 27. National Informatics Centre State Centre, Chhattisgarh 28. National Informatics Centre, Arwal District, Bihar 29. National Informatics Centre, District Unit, Yamuna Nagar 30. National Informatics Centre, District Unit, Yamuna Nagar 31. National Informatics Centre, Gaya District 32. National Informatics Centre, Gopalganj District 33. National Informatics Centre, Gopalganj District 34. National Informatics Centre, Haryana 35. National Informatics Centre, Jammui District 36. National Informatics Centre, Jammui District 37. National Informatics Centre, Kaimur District 38. National Informatics Centre, Kaimur District 39. National Informatics Centre, Kaimur District 40. National Informatics Centre, Kaimur District 41. National Informatics Centre, Sand(M.P.) 41. National Informatics Centre, Sandol 42. National Informatics Centre, Sandol 43. National Informatics Centre, Sandol 44. Rajasthan Government 45. Shambhavi-Hotels 46. State Institute of Disaster Management 47. TCSL In Cooperation With NIC & JAPIT Validation HTML5 48. Tourism Department, Government Of Jharkhand   | 17. | National Informatics Center, Madhya Pradesh                    | 01 |
| 20. National Informatics Centre, Rohtas  21. National Informatics Centre Bihar State Centre, Bihar  22. National Informatics Centre District Unit, Aurangabad (Bihar)  23. National Informatics Centre District Unit, Banka (Bihar)  24. National Informatics Centre District Unit, Dumka, Jharkhand  25. National Informatics Centre Haryana State Centre  26. National Informatics Centre State Centre, Bihar  27. National Informatics Centre State Centre, Chhattisgarh  28. National Informatics Centre, Arwal District, Bihar  29. National Informatics Centre, District Unit, Yamuna Nagar  30. National Informatics Centre, District Unit, Yamuna Nagar  31. National Informatics Centre, East Champaran District  32. National Informatics Centre, Gopalganj District  33. National Informatics Centre, Haryana  34. National Informatics Centre, Haryana  35. National Informatics Centre, Jammui District  36. National Informatics Centre, Jammui District  37. National Informatics Centre, Kaimur District  38. National Informatics Centre, Kaimur District  39. National Informatics Centre, Kaimur District  31. National Informatics Centre, Kaimur District  31. National Informatics Centre, Satha (M.P.)  32. National Informatics Centre, Satha (M.P.)  33. National Informatics Centre, Satha (M.P.)  34. National Informatics Centre, Satha (M.P.)  35. National Informatics Centre, Satha (M.P.)  36. National Informatics Centre, Satha (M.P.)  37. National Informatics Centre, Satha (M.P.)  38. National Informatics Centre, Sathadol  40. National Informatics Centre, Sathadol  41. National Informatics Centre, Sathadol  42. National Informatics Centre, Jehanabad District  43. National Informatics Centre, Jehanabad District  44. Rajasthan Government  45. Shambhavi-Hotels  46. State Institute of Disaster Management  47. TCSL In Cooperation With NIC & JAPIT Validation HTML5  48. Tourism Department, Government Of Jharkhand  49. Tourism Department, Government Of Jharkhand  | 18. | National Informatics Centre                                    | 91 |
| 21.       National Informatics Centre Bihar State Centre, Bihar       09         22.       National Informatics Centre District Unit, Aurangabad (Bihar)       01         23.       National Informatics Centre District Unit, Banka (Bihar)       01         24.       National Informatics Centre District Unit, Dumka, Jharkhand       01         25.       National Informatics Centre Bata Centre       01         26.       National Informatics Centre State Centre, Bihar       01         27.       National Informatics Centre, State Centre, Chhattisgarh       01         28.       National Informatics Centre, Arwal District, Bihar       01         29.       National Informatics Centre, District Unit, Khagaria, Bihar       01         30.       National Informatics Centre, District Unit, Yamuna Nagar       01         31.       National Informatics Centre, East Champaran District       01         32.       National Informatics Centre, Gaya District       01         33.       National Informatics Centre, Gopalganj District       01         34.       National Informatics Centre, Haryana       02         35.       National Informatics Centre, Jammui District       01         36.       National Informatics Centre, Kaimur District       01         37.       National Informatics Centre, Kaimur District   | 19. | National Informatics Centre, Bhojpur                           | 01 |
| 22. National Informatics Centre District Unit, Aurangabad (Bihar)  23. National Informatics Centre District Unit, Banka (Bihar)  24. National Informatics Centre District Unit, Dumka, Jharkhand  25. National Informatics Centre Haryana State Centre  26. National Informatics Centre State Centre, Bihar  27. National Informatics Centre State Centre, Chhattisgarh  28. National Informatics Centre, Arwal District, Bihar  29. National Informatics Centre, District Unit Khagaria, Bihar  30. National Informatics Centre, District Unit, Yamuna Nagar  31. National Informatics Centre, East Champaran District  32. National Informatics Centre, Gaya District  33. National Informatics Centre, Gopalganj District  34. National Informatics Centre, Haryana  35. National Informatics Centre, Jammui District  36. National Informatics Centre, Jammui District  37. National Informatics Centre, Kaimur District  38. National Informatics Centre, Kaimur District  39. National Informatics Centre, Kaimur District  40. National Informatics Centre, Satna (M.P.)  41. National Informatics Centre, Satna (M.P.)  42. National Informatics Centre, Shahdol  43. National Informatics Centre, Shahdol  44. National Informatics Centre, Jehanabad District  43. National Informatics Centre, Jehanabad District  44. Rajasthan Government  45. Shambhavi-Hotels  46. State Institute of Health And Family Welfare, Jaipur  47. TCSL In Cooperation With NIC & JAPIT Validation HTML5  48. Tourism Department, Government of Jharkhand   | 20. | National Informatics Centre, Rohtas                            | 01 |
| 23. National Informatics Centre District Unit, Banka (Bihar)  24. National Informatics Centre District Unit, Dumka, Jharkhand  25. National Informatics Centre Haryana State Centre  26. National Informatics Centre State Centre, Bihar  27. National Informatics Centre State Centre, Chhattisgarh  28. National Informatics Centre, Arwal District, Bihar  29. National Informatics Centre, District Unit Khagaria, Bihar  30. National Informatics Centre, District Unit, Yamuna Nagar  31. National Informatics Centre, East Champaran District  32. National Informatics Centre, Gaya District  33. National Informatics Centre, Gopalganj District  34. National Informatics Centre, Haryana  35. National Informatics Centre, Jammui District  36. National Informatics Centre, Jammui District  37. National Informatics Centre, Kaimur District  38. National Informatics Centre, Kaimur District  39. National Informatics Centre, Kaimur District  40. National Informatics Centre, Mandla, Madhya Pradesh  40. National Informatics Centre, Satna (M.P.)  41. National Informatics Centre, Satna (M.P.)  42. National Informatics Centre, Jehanabad District  43. National Informatics Centre, Jehanabad District  44. Rajasthan Government  45. Shambhavi-Hotels  46. State Institute of Bealth And Family Welfare, Jaipur  47. TCSL In Cooperation With NIC & JAPIT Validation HTML5  48. Tourism Department, Government Of Jharkhand  20.  | 21. | National Informatics Centre Bihar State Centre, Bihar          | 09 |
| 24.       National Informatics Centre District Unit, Dumka, Jharkhand       01         25.       National Informatics Centre Haryana State Centre       01         26.       National Informatics Centre State Centre, Bihar       01         27.       National Informatics Centre State Centre, Chhattisgarh       01         28.       National Informatics Centre, Arwal District, Bihar       01         29.       National Informatics Centre, District Unit, Khagaria, Bihar       01         30.       National Informatics Centre, District Unit, Yamuna Nagar       01         31.       National Informatics Centre, East Champaran District       01         32.       National Informatics Centre, Gopalganj District       01         33.       National Informatics Centre, Haryana       02         34.       National Informatics Centre, Haryana       02         35.       National Informatics Centre, Jammui District       01         36.       National Informatics Centre, Kaimur District       01         37.       National Informatics Centre, Kaimur District       01         38.       National Informatics Centre, Kishanganj District       01         39.       National Informatics Centre, Satna (M.P.)       01         40.       National Informatics Centre, Shahdol       01   | 22. | National Informatics Centre District Unit, Aurangabad (Bihar)  | 01 |
| 25. National Informatics Centre Haryana State Centre  26. National Informatics Centre State Centre, Bihar  27. National Informatics Centre State Centre, Chhattisgarh  28. National Informatics Centre, Arwal District, Bihar  29. National Informatics Centre, District Unit Khagaria, Bihar  30. National Informatics Centre, District Unit, Yamuna Nagar  31. National Informatics Centre, East Champaran District  32. National Informatics Centre, Gaya District  33. National Informatics Centre, Gopalganj District  34. National Informatics Centre, Haryana  35. National Informatics Centre, Jammui District  36. National Informatics Centre, Jammui District  37. National Informatics Centre, Kaimur District  38. National Informatics Centre, Kaimur District  39. National Informatics Centre, Kishanganj District  40. National Informatics Centre, Mandla, Madhya Pradesh  40. National Informatics Centre, Satna (M.P.)  41. National Informatics Centre, Satna (M.P.)  41. National Informatics Centre, Jehanabad District  42. National Informatics Centre, Jehanabad District  43. National Institute of Disaster Management  44. Rajasthan Government  45. Shambhavi-Hotels  46. State Institute of Health And Family Welfare, Jaipur  47. TCSL In Cooperation With NIC & JAPIT Validation HTML5  48. Tourism Department, Government Of Jharkhand  02   | 23. | National Informatics Centre District Unit, Banka (Bihar)       | 01 |
| 26. National Informatics Centre State Centre, Bihar  27. National Informatics Centre State Centre, Chhattisgarh  28. National Informatics Centre, Arwal District, Bihar  29. National Informatics Centre, District Unit Khagaria, Bihar  30. National Informatics Centre, District Unit, Yamuna Nagar  31. National Informatics Centre, East Champaran District  32. National Informatics Centre, Gaya District  33. National Informatics Centre, Gopalganj District  34. National Informatics Centre, Haryana  35. National Informatics Centre, Haryana  36. National Informatics Centre, Jammui District  37. National Informatics Centre, Kaimur District  38. National Informatics Centre, Kaimur District  39. National Informatics Centre, Kishanganj District  30. National Informatics Centre, Mandla, Madhya Pradesh  40. National Informatics Centre, Satna (M.P.)  41. National Informatics Centre, Satna (M.P.)  42. National Informatics Centre, Jehanabad District  43. National Informatics Centre, Jehanabad District  44. Rajasthan Government  45. Shambhavi-Hotels  46. State Institute of Health And Family Welfare, Jaipur  47. TCSL In Cooperation With NIC & JAPIT Validation HTML5  48. Tourism Department, Government Of Jharkhand  01  | 24. | National Informatics Centre District Unit, Dumka, Jharkhand    | 01 |
| 27. National Informatics Centre State Centre, Chhattisgarh 28. National Informatics Centre, Arwal District, Bihar 29. National Informatics Centre, District Unit Khagaria, Bihar 30. National Informatics Centre, District Unit, Yamuna Nagar 31. National Informatics Centre, East Champaran District 32. National Informatics Centre, Gaya District 33. National Informatics Centre, Gopalganj District 34. National Informatics Centre, Haryana 35. National Informatics Centre, Haryana 36. National Informatics Centre, Jammui District 37. National Informatics Centre, Kaimur District 38. National Informatics Centre, Kaimur District 39. National Informatics Centre, Kishanganj District 39. National Informatics Centre, Mandla, Madhya Pradesh 40. National Informatics Centre, Satna (M.P.) 41. National Informatics Centre, Satna (M.P.) 42. National Informatics Centre, Jehanabad District 43. National Informatics Centre, Jehanabad District 44. Rajasthan Government 45. Shambhavi-Hotels 46. State Institute of Disaster Management 47. TCSL In Cooperation With NIC & JAPIT Validation HTML5 48. Tourism Department, Government Of Jharkhand 40. Tourism Department, Government Of Jharkhand   | 25. | National Informatics Centre Haryana State Centre               | 01 |
| 28. National Informatics Centre, Arwal District, Bihar  29. National Informatics Centre, District Unit Khagaria, Bihar  30. National Informatics Centre, District Unit, Yamuna Nagar  31. National Informatics Centre, East Champaran District  32. National Informatics Centre, Gaya District  33. National Informatics Centre, Gopalganj District  34. National Informatics Centre, Haryana  35. National Informatics Centre, Haryana  36. National Informatics Centre, Jammui District  37. National Informatics Centre, Kaimur District  38. National Informatics Centre, Kaimur District  39. National Informatics Centre, Kishanganj District  39. National Informatics Centre, Mandla, Madhya Pradesh  40. National Informatics Centre, Satna (M.P.)  41. National Informatics Centre, Satna (M.P.)  41. National Informatics Centre, Jehanabad District  43. National Informatics Centre, Jehanabad District  44. Rajasthan Government  45. Shambhavi-Hotels  46. State Institute of Health And Family Welfare, Jaipur  47. TCSL In Cooperation With NIC & JAPIT Validation HTML5  48. Tourism Department, Government Of Jharkhand  02   | 26. | National Informatics Centre State Centre, Bihar                | 01 |
| 29. National Informatics Centre, District Unit Khagaria, Bihar  30. National Informatics Centre, District Unit, Yamuna Nagar  31. National Informatics Centre, East Champaran District  32. National Informatics Centre, Gaya District  33. National Informatics Centre, Gopalganj District  34. National Informatics Centre, Haryana  02.  35. National Informatics Centre, Jammui District  36. National Informatics Centre, Jammui District  37. National Informatics Centre, Kaimur District  38. National Informatics Centre, Kaimur District  39. National Informatics Centre, Kishanganj District  40. National Informatics Centre, Mandla, Madhya Pradesh  40. National Informatics Centre, Satna (M.P.)  41. National Informatics Centre, Shahdol  42. National Informatics Centre, Jehanabad District  43. National Informatics Centre, Jehanabad District  44. Rajasthan Government  45. Shambhavi-Hotels  46. State Institute of Health And Family Welfare, Jaipur  47. TCSL In Cooperation With NIC & JAPIT Validation HTML5  48. Tourism Department, Government Of Jharkhand  02   | 27. | National Informatics Centre State Centre, Chhattisgarh         | 01 |
| 30. National Informatics Centre, District Unit, Yamuna Nagar 31. National Informatics Centre, East Champaran District 32. National Informatics Centre, Gaya District 33. National Informatics Centre, Gopalganj District 34. National Informatics Centre, Haryana 02 35. National Informatics Centre, Jammui District 01 36. National Informatics Centre, Jammui District 01 37. National Informatics Centre, Kaimur District 01 38. National Informatics Centre, Kishanganj District 01 39. National Informatics Centre, Mandla, Madhya Pradesh 01 40. National Informatics Centre, Satna (M.P.) 01 41. National Informatics Centre, Satna (M.P.) 01 42. National Informatics Centre, Jehanabad District 01 43. National Informatics Centre, Jehanabad District 01 44. Rajasthan Government 03 45. Shambhavi-Hotels 01 46. State Institute of Health And Family Welfare, Jaipur 01 47. TCSL In Cooperation With NIC & JAPIT Validation HTML5 01 48. Tourism Department, Government Of Jharkhand 02  | 28. | National Informatics Centre, Arwal District, Bihar             | 01 |
| 31. National Informatics Centre, East Champaran District 32. National Informatics Centre, Gaya District 33. National Informatics Centre, Gopalganj District 34. National Informatics Centre, Haryana 02 35. National Informatics Centre, Jammui District 01 36. National Informatics Centre, Jammui District 01 37. National Informatics Centre, Kaimur District 01 38. National Informatics Centre, Kishanganj District 01 39. National Informatics Centre, Mandla, Madhya Pradesh 01 40. National Informatics Centre, Satna (M.P.) 01 41. National Informatics Centre, Shahdol 01 42. National Informatics Centre, Jehanabad District 01 43. National Institute of Disaster Management 04. Rajasthan Government 03 45. Shambhavi-Hotels 06 46. State Institute of Health And Family Welfare, Jaipur 07 47. TCSL In Cooperation With NIC & JAPIT Validation HTML5 08 09 00 01 01 01 01 01 01 01 01 01 01 01 01  | 29. | National Informatics Centre, District Unit Khagaria, Bihar     | 01 |
| 32. National Informatics Centre, Gaya District  33. National Informatics Centre, Gopalganj District  34. National Informatics Centre, Haryana  02.  35. National Informatics Centre, Jammui District  01.  36. National Informatics Centre, Jharkhand  11.  37. National Informatics Centre, Kaimur District  01.  38. National Informatics Centre, Kishanganj District  01.  39. National Informatics Centre, Mandla, Madhya Pradesh  40. National Informatics Centre, Satna (M.P.)  41. National Informatics Centre, Shahdol  42. National Informatics Centre, Jehanabad District  01.  43. National Informatics Centre, Jehanabad District  01.  44. Rajasthan Government  03.  45. Shambhavi-Hotels  04. State Institute of Health And Family Welfare, Jaipur  05.  47. TCSL In Cooperation With NIC & JAPIT Validation HTML5  06.  48. Tourism Department, Government Of Jharkhand  08.   | 30. | National Informatics Centre, District Unit, Yamuna Nagar       | 01 |
| 33. National Informatics Centre, Gopalganj District  34. National Informatics Centre, Haryana  35. National Informatics Centre, Jammui District  36. National Informatics Centre, Jharkhand  37. National Informatics Centre, Kaimur District  38. National Informatics Centre, Kishanganj District  39. National Informatics Centre, Mandla, Madhya Pradesh  40. National Informatics Centre, Satna (M.P.)  41. National Informatics Centre, Shahdol  42. National Informatics Centre, Jehanabad District  43. National Informatics Centre, Jehanabad District  44. Rajasthan Government  45. Shambhavi-Hotels  46. State Institute of Health And Family Welfare, Jaipur  47. TCSL In Cooperation With NIC & JAPIT Validation HTML5  48. Tourism Department, Government Of Jharkhand  02  | 31. | National Informatics Centre, East Champaran District           | 01 |
| 34. National Informatics Centre, Haryana  35. National Informatics Centre, Jammui District  36. National Informatics Centre, Jharkhand  37. National Informatics Centre, Kaimur District  38. National Informatics Centre, Kishanganj District  39. National Informatics Centre, Mandla, Madhya Pradesh  40. National Informatics Centre, Satna (M.P.)  41. National Informatics Centre, Shahdol  42. National Informatics Centre, Jehanabad District  43. National Institute of Disaster Management  44. Rajasthan Government  45. Shambhavi-Hotels  46. State Institute of Health And Family Welfare, Jaipur  47. TCSL In Cooperation With NIC & JAPIT Validation HTML5  48. Tourism Department, Government Of Jharkhand  02   | 32. | National Informatics Centre, Gaya District                     | 01 |
| 35. National Informatics Centre, Jammui District  36. National Informatics Centre, Jharkhand  37. National Informatics Centre, Kaimur District  38. National Informatics Centre, Kishanganj District  39. National Informatics Centre, Mandla, Madhya Pradesh  40. National Informatics Centre, Satna (M.P.)  41. National Informatics Centre, Shahdol  42. National Informatics Centre, Jehanabad District  43. National Informatics Centre, Jehanabad District  44. Rajasthan Government  45. Shambhavi-Hotels  46. State Institute of Health And Family Welfare, Jaipur  47. TCSL In Cooperation With NIC & JAPIT Validation HTML5  48. Tourism Department, Government Of Jharkhand  92   | 33. | National Informatics Centre, Gopalganj District                | 01 |
| 36. National Informatics Centre, Jharkhand  37. National Informatics Centre, Kaimur District  38. National Informatics Centre, Kishanganj District  39. National Informatics Centre, Mandla, Madhya Pradesh  40. National Informatics Centre, Satna (M.P.)  41. National Informatics Centre, Shahdol  42. National Informatics Centre, Jehanabad District  43. National Institute of Disaster Management  44. Rajasthan Government  45. Shambhavi-Hotels  46. State Institute of Health And Family Welfare, Jaipur  47. TCSL In Cooperation With NIC & JAPIT Validation HTML5  48. Tourism Department, Government Of Jharkhand  02   | 34. | National Informatics Centre, Haryana                           | 02 |
| 37. National Informatics Centre, Kaimur District  38. National Informatics Centre, Kishanganj District  39. National Informatics Centre, Mandla, Madhya Pradesh  40. National Informatics Centre, Satna (M.P.)  41. National Informatics Centre, Shahdol  42. National Informatics Centre, Jehanabad District  43. National Institute of Disaster Management  44. Rajasthan Government  45. Shambhavi-Hotels  46. State Institute of Health And Family Welfare, Jaipur  47. TCSL In Cooperation With NIC & JAPIT Validation HTML5  48. Tourism Department, Government Of Jharkhand  02   | 35. | National Informatics Centre, Jammui District                   | 01 |
| 38. National Informatics Centre, Kishanganj District  39. National Informatics Centre, Mandla, Madhya Pradesh  40. National Informatics Centre, Satna (M.P.)  41. National Informatics Centre, Shahdol  42. National Informatics Centre, Jehanabad District  43. National Institute of Disaster Management  44. Rajasthan Government  45. Shambhavi-Hotels  46. State Institute of Health And Family Welfare, Jaipur  47. TCSL In Cooperation With NIC & JAPIT Validation HTML5  48. Tourism Department, Government Of Jharkhand  02   | 36. | National Informatics Centre, Jharkhand                         | 11 |
| 39. National Informatics Centre, Mandla, Madhya Pradesh 40. National Informatics Centre, Satna (M.P.) 41. National Informatics Centre, Shahdol 42. National Informatics Centre, Jehanabad District 43. National Institute of Disaster Management 44. Rajasthan Government 45. Shambhavi-Hotels 46. State Institute of Health And Family Welfare, Jaipur 47. TCSL In Cooperation With NIC & JAPIT Validation HTML5 48. Tourism Department, Government Of Jharkhand 02   | 37. | National Informatics Centre, Kaimur District                   | 01 |
| 40. National Informatics Centre, Satna (M.P.)  41. National Informatics Centre, Shahdol  42. National Informatics Centre, Jehanabad District  43. National Institute of Disaster Management  44. Rajasthan Government  45. Shambhavi-Hotels  46. State Institute of Health And Family Welfare, Jaipur  47. TCSL In Cooperation With NIC & JAPIT Validation HTML5  48. Tourism Department, Government Of Jharkhand  02  | 38. | National Informatics Centre, Kishanganj District               | 01 |
| 41.National Informatics Centre, Shahdol0142.National Informatics Centre, Jehanabad District0143.National Institute of Disaster Management0144.Rajasthan Government0345.Shambhavi-Hotels0146.State Institute of Health And Family Welfare, Jaipur0147.TCSL In Cooperation With NIC & JAPIT Validation HTML50148.Tourism Department, Government Of Jharkhand02   | 39. | National Informatics Centre, Mandla, Madhya Pradesh            | 01 |
| 42.National Informatics Centre, Jehanabad District0143.National Institute of Disaster Management0144.Rajasthan Government0345.Shambhavi-Hotels0146.State Institute of Health And Family Welfare, Jaipur0147.TCSL In Cooperation With NIC & JAPIT Validation HTML50148.Tourism Department, Government Of Jharkhand02  | 40. | National Informatics Centre, Satna (M.P.)                      | 01 |
| 43.National Institute of Disaster Management0144.Rajasthan Government0345.Shambhavi-Hotels0146.State Institute of Health And Family Welfare, Jaipur0147.TCSL In Cooperation With NIC & JAPIT Validation HTML50148.Tourism Department, Government Of Jharkhand02  | 41. | National Informatics Centre, Shahdol                           | 01 |
| 44.Rajasthan Government0345.Shambhavi-Hotels0146.State Institute of Health And Family Welfare, Jaipur0147.TCSL In Cooperation With NIC & JAPIT Validation HTML50148.Tourism Department, Government Of Jharkhand02  | 42. | National Informatics Centre, Jehanabad District                | 01 |
| 45. Shambhavi-Hotels  46. State Institute of Health And Family Welfare, Jaipur  47. TCSL In Cooperation With NIC & JAPIT Validation HTML5  48. Tourism Department, Government Of Jharkhand  02   | 43. | National Institute of Disaster Management                      | 01 |
| 46. State Institute of Health And Family Welfare, Jaipur 01 47. TCSL In Cooperation With NIC & JAPIT Validation HTML5 01 48. Tourism Department, Government Of Jharkhand 02  | 44. | Rajasthan Government   | 03 |
| 47. TCSL In Cooperation With NIC & JAPIT Validation HTML5 01 48. Tourism Department, Government Of Jharkhand 02  | 45. | Shambhavi-Hotels   | 01 |
| 48. Tourism Department, Government Of Jharkhand 02   | 46. | State Institute of Health And Family Welfare, Jaipur           | 01 |
| 1  | 47. | TCSL In Cooperation With NIC & JAPIT Validation HTML5          | 01 |
| 49. West Bengal Government 01  | 48. | Tourism Department, Government Of Jharkhand                    | 02 |
|  | 49. | West Bengal Government   | 01 |

### **Details of Ground Water Information of Ganga Basin**

| S. No | Organization  | No. of  |
|-------|---|---------|
|       |   | Reposts |
| 1.    | Government of Bihar, Central Ground Water Board, Ministry of    | 44      |
|       | Water Resources, Government of India                            |         |
| 2.    | Government of Madhya Pradesh, Central Ground Water Board,       | 28      |
|       | Ministry of Water Resources, Government of India, North Central |         |
|       | Region  |         |
| 3.    | Government of Jharkhand, Central Ground Water Board, Ministry   | 21      |
|       | of Water Resources, Government of India, State Unit office,     |         |
|       | Ranchi, Mid-Eastern Region, Patna                               |         |
| 4.    | Government of Haryana, Central Ground Water Board, Ministry     | 15      |
|       | of Water Resources, Government of India, North Western Region,  |         |
|       | Chandigarh  |         |
| 5.    | Government of West Bengal, Central Ground Water Board,          | 14      |
|       | Ministry of Water Resources, Government of India                |         |
| 6.    | Government of Himachal Pradesh, Central Ground Water Board,     | 05      |
|       | Ministry of Water Resources, Government of India, Northern      |         |
|       | Himalayan Region, Dharamsala                                    |         |
| 7.    | Government of Uttar Pradesh, Central Ground Water Board,        | 01      |
|       | Ministry of Water Resources, Government of India                |         |
| 8.    | Government of Rajasthan, Central Ground Water Board, Ministry   | 08      |
|       | of Water Resources, Government of India, Western Region,        |         |
|       | Jaipur  |         |
| 9.    | Government of Delhi, Central Ground Water Board, Ministry of    | 08      |
|       | Water Resources, State Unit office, New Delhi                   |         |
| 10.   | Government of Kota, Government of India, Ministry of Water      | 01      |
|       | Resources, Central Ground Water Board                           |         |
| 11.   | Government of Vidhisha, Ministry of Water Resources, Central    | 01      |
|       | Ground Water Board  |         |

# **Details of Journals Papers on Ganga Basin**

| S.No | Journals                         | No.of   |
|------|----------------------------------|---------|
|      |                                  | Journal |
| 1.   | Acta Geophysica                  | 04      |
| 2.   | Acta Oceanologica Sinica         | 01      |
| 3.   | Advances in Atmospheric Sciences | 01      |
| 4.   | Agricultural Research            | 01      |
| 5.   | Agriculture and Human Values     | 04      |

| 6.  | Agro forestry Systems                                    | 01 |
|-----|--|----|
| 7.  | Air Quality, Atmosphere & Health                         | 01 |
| 8.  | AMBIO  | 03 |
| 9.  | Applied Geomatics  | 02 |
| 10. | Applied Microbiology and Biotechnology                   | 02 |
| 11. | Applied Water Science                                    | 24 |
| 12. | Aquatic Ecology  | 01 |
| 13. | Aquatic Geochemistry                                     | 04 |
| 14. | Aquatic Sciences   | 03 |
| 15. | Arabian Journal of Geosciences                           | 25 |
| 16. | Archives of Environmental Contamination and Toxicology   | 01 |
| 17. | Asia-Pacific Journal of Atmospheric Sciences             | 01 |
| 18. | Bandung: Journal of the Global South                     | 05 |
| 19. | Beaches and Coastal Geology                              | 02 |
|     | Part of the series Encyclopedia of Earth Science         |    |
| 20. | Biochemical Genetics                                     | 02 |
| 21. | Biodiversity & Conservation                              | 03 |
| 22. | Biogeochemistry  | 01 |
| 23. | Biologia Plantarum                                       | 02 |
| 24. | BMC Medical Genomics                                     | 01 |
| 25. | BMC Microbiology   | 01 |
| 26. | Boundary-Layer Meteorology                               | 01 |
| 27. | Bulletin of Earthquake Engineering                       | 02 |
| 28. | Bulletin of Engineering Geology and the Environment      | 01 |
| 29. | Bulletin of Environmental Contamination and Toxicology   | 27 |
| 30. | Bulletin of the International Association of Engineering | 01 |
|     | Geology  |    |
| 31. | Chinese Journal of Geochemistry                          | 02 |
| 32. | Chinese Science Bulletin                                 | 04 |
| 33. | Clean Technologies and Environmental Policy              | 03 |
| 34. | Climate Dynamics   | 18 |
| 35. | Climatic Change  | 21 |
| 36. | Conservation Genetics                                    | 01 |
| 37. | Contributions to Mineralogy and Petrology                | 01 |
| 38. | Current Infectious Disease Reports                       | 01 |
| 39. | Current Microbiology                                     | 03 |
| 40. | Current Pollution Reports                                | 02 |

| 41. | Decision   | 02  |
|-----|--|-----|
| 42. | Earth Science Informatics                                | 02  |
| 43. | EcoHealth  | 01  |
| 44. | Ecological Processes                                     | 02  |
| 45. | Encyclopedia of the History of Science, Technology, and  | 01  |
|     | Medicine in Non-Western Cultures                         |     |
| 46. | Encyclopedia of Hydrology and Lakes                      | 01  |
|     | Part of the series Encyclopedia of Earth Science         |     |
| 47. | Encyclopedia of Lakes and Reservoirs                     | 02  |
|     | Part of the series Encyclopedia of Earth Sciences Series |     |
| 48. | Encyclopedia of Natural Hazards                          | 01  |
|     | Part of the series Encyclopedia of Earth Sciences Series |     |
| 49. | Encyclopedia of the World's Coastal Landforms            | 01  |
| 50. | Encyclopedia of Coastal Science                          | 01  |
|     | Part of the series Encyclopedia of Earth Science Series  |     |
| 51. | Encyclopedia of World Climatology                        | 01  |
|     | Part of the series Encyclopedia of Earth Sciences Series |     |
| 52. | Energy, Ecology and Environment                          | 02  |
| 53. | Environment, Development and Sustainability              | 10  |
| 54. | Environmental and Resource Economics                     | 01  |
| 55. | Environmental Biology of Fishes                          | 02  |
| 56. | Environmental Chemistry Letters                          | 01  |
| 57. | Environmental Earth Sciences                             | 51  |
| 58. | Environmental Fluid Mechanics                            | 01  |
| 59. | Environmental Geochemistry and Health                    | 13  |
| 60. | Environmental Geology                                    | 40  |
| 61. | Environmental Geology and Water Sciences                 | 01  |
| 62. | Environmental Management                                 | 13  |
| 63. | Environmental Modeling & Assessment                      | 01  |
| 64. | Environmental Monitoring and Assessment                  | 105 |
| 65. | Environmental Processes                                  | 01  |
| 66. | Environmental Science and Pollution Research             | 15  |
| 67. | Environmentalist   | 08  |
| 68. | Estuaries  | 01  |
| 69. | European Journal of Epidemiology                         | 01  |
| 70. | European Journal of Wildlife Research                    | 01  |
| 71. | Exposure and Health                                      | 01  |

| 70   | Г.  | 00 |
|------|---|----|
| 72.  | Facies  | 02 |
| 73.  | Fish Physiology and Biochemistry  | 01 |
| 74.  | Forest Science and Practice   | 02 |
| 75.  | Forestry Studies in China   | 01 |
| 76.  | Frontiers of Earth Science  | 02 |
| 77.  | Frontiers of Earth Science in China   | 07 |
| 78.  | Genetic Resources and Crop Evolution  | 02 |
| 79.  | Geochemistry International  | 01 |
| 80.  | Geochronometria   | 01 |
| 81.  | Geoenvironmental Disasters  | 01 |
| 82.  | GeoJournal  | 08 |
| 83.  | Geologie en Mijnbouw  | 01 |
| 84.  | Geologische Rundschau   | 04 |
| 85.  | Geo-Marine Letters  | 04 |
| 86.  | Geosciences Journal   | 03 |
| 87.  | Geotechnical and Geological Engineering   | 02 |
| 88.  | Human Ecology   | 04 |
| 89.  | Hydrobiologia   | 19 |
| 90.  | Hydrobiological Bulletin  | 05 |
| 91.  | Hydrogeology Journal  | 16 |
| 92.  | Ichthyological Research   | 01 |
| 93.  | Indian Journal of Clinical Biochemistry   | 03 |
| 94.  | International Aquatic Research  | 02 |
| 95.  | International Environmental Agreements: Politics, Law and Economics               | 04 |
| 96.  | International Journal of Advances in Engineering Sciences and Applied Mathematics | 01 |
| 97.  | International Journal of Disaster Risk Science                                    | 01 |
| 98.  | International Journal of Earth Sciences   | 06 |
| 99.  | International Journal of Environmental Science & Technology                       | 04 |
| 100. | International Journal of Geo-Engineering  | 01 |
| 101. | International Journal of Hindu Studies  | 01 |
| 102. | Izvestiya, Physics of the Solid Earth   | 01 |
| 103. | Journal of Applied Phycology  | 01 |
| 104. | Journal of Atmospheric Chemistry  | 01 |
| 105. | Journal of Biological Research-Thessaloniki                                       | 01 |
| 106. | Journal of Biosciences  | 01 |

| 107. | Journal of Coastal Conservation                                  | 04 |
|------|--|----|
| 108. | Journal of Direct, Data and Digital Marketing Practice           | 01 |
| 109. | Journal of Environmental Studies and Sciences                    | 47 |
| 110. | Journal of Ethnobiology and Ethnomedicine                        | 02 |
| 111. | Journal of Forestry Research                                     | 02 |
| 112. | Journal of Geodesy   | 02 |
| 113. | Journal of Geographical Science                                  | 03 |
| 114. | Journal of Grid Computing  | 01 |
| 115. | Journal of Ichthyology   | 02 |
| 116. | Journal of Indian Philosophy                                     | 03 |
| 117. | Journal of Mammalian Evolution                                   | 01 |
| 118. | Journal of Meteorological Research                               | 02 |
| 119. | Journal of Mountain Science                                      | 13 |
| 120. | Journal of Oceanography  | 01 |
| 121. | Journal of Parasitic Diseases                                    | 05 |
| 122. | Journal of Public Health Policy                                  | 01 |
| 123. | Journal of Radio analytical and Nuclear Chemistry                | 04 |
| 124. | Journal of Religion and Health                                   | 01 |
| 125. | Journal of the Geological Society of India                       | 44 |
| 126. | Journal of the Indian Society of Photo-Interpretation            | 04 |
| 127. | Journal of the Indian Society of Photo-Interpretation and Remote | 09 |
|      | Sensing  |    |
| 128. | Journal of the Indian Society of Remote Sensing                  | 60 |
| 129. | Journal of The Institution of Engineers (India): Series A        | 02 |
| 130. | Journal of Water Chemistry and Technology                        | 01 |
| 131. | Journal of World Prehistory                                      | 03 |
| 132. | Kew Bulletin   | 01 |
| 133. | KSCE Journal of Civil Engineering                                | 06 |
| 134. | Landscape and Ecological Engineering                             | 01 |
| 135. | Landslides   | 01 |
| 136. | Lithology and Mineral Resources                                  | 01 |
| 137. | MAPAN  | 02 |
| 138. | Marine Biodiversity  | 01 |
| 139. | Marine Geophysical Researches                                    | 01 |
| 140. | Mathematical Geology   | 02 |
|      | Matagralagy and Atmospharia Dhysics                              | 03 |
| 141. | Meteorology and Atmospheric Physics                              | 03 |

| 143. | Mineralium Deposita                                       | 01 |
|------|---|----|
| 144. | Mineralogy and Petrology                                  | 01 |
| 145. | Mitigation and Adaptation Strategies for Global Change    | 04 |
| 146. | Modeling Earth Systems and Environment                    | 08 |
| 147. | Molecular Biology Reports                                 | 02 |
| 148. | Mycorrhiza  | 02 |
| 149. | Mycorrhiza  | 02 |
| 150. | Mycoscience   | 02 |
| 151. | National Academy Science Letters                          | 07 |
| 152. | Natural Hazards   | 54 |
| 153. | Natural Resources Research                                | 01 |
| 154. | Neural Computing and Applications                         | 01 |
| 155. | Ocean Dynamics  | 02 |
| 156. | Oceanographic Literature Review                           | 01 |
| 157. | Oceanology  | 01 |
| 158. | Oecologia   | 01 |
| 159. | Organic Agriculture                                       | 01 |
| 160. | Organisms Diversity & Evolution                           | 01 |
| 161. | Paddy and Water Environment                               | 04 |
| 162. | Papers in Regional Science                                | 01 |
| 163. | Plant and Soil  | 05 |
| 164. | Planta  | 02 |
| 165. | Population and Environment                                | 01 |
| 166. | Population Ecology  | 01 |
| 167. | Proceedings of the Indian Academy of Sciences - Earth and | 12 |
|      | Planetary Sciences  |    |
| 168. | Proceedings of the Indian Academy of Sciences - Section A | 04 |
| 169. | Proceedings of the Indian Academy of Sciences - Section B | 07 |
| 170. | Proceedings of the National Academy of Sciences, India    | 03 |
|      | Section A: Physical Sciences                              |    |
| 171. | Proceedings of the National Academy of Sciences, India    | 10 |
|      | Section B: Biological Sciences                            |    |
| 172. | Proceedings of the Zoological Society                     | 07 |
| 173. | Proceedings: Animal Sciences                              | 03 |
| 174. | Progress in Earth and Planetary Science                   | 01 |
| 175. | Psychological Studies                                     | 01 |
| 176. | Pure and Applied geophysics                               | 02 |

| 177. | Regional Environmental Change                                 | 07 |
|------|---|----|
| 178. | Rendiconti Lincei   | 01 |
| 179. | Research on Chemical Intermediates                            | 01 |
| 180. | Resonance   | 02 |
| 181. | Reviews in Fish Biology and Fisheries                         | 05 |
| 182. | Russian Journal of Genetics                                   | 01 |
| 183. | Sadhana   | 11 |
| 184. | Science China Earth Sciences                                  | 03 |
| 185. | Science in China Series D: Earth Sciences                     | 02 |
| 186. | Science in China Series E: Technological Sciences             | 01 |
| 187. | Senckenbergiana maritima                                      | 02 |
| 188. | Sophia  | 01 |
| 189. | Spatial Information Research                                  | 03 |
| 190. | Springer Plus   | 03 |
| 191. | Stochastic Environmental Research and Risk Assessment         | 04 |
| 192. | Sugar Tech  | 02 |
| 193. | Sustainability Science  | 05 |
| 194. | Sustainable Water Resources Management                        | 08 |
| 195. | The Environmentalist  | 12 |
| 196. | The European Physical Journal                                 | 03 |
| 197. | The Geneva Papers on Risk and Insurance - Issues and Practice | 01 |
| 198. | Theoretical and Applied Climatology                           | 10 |
| 199. | Theoretical and Applied Genetics                              | 01 |
| 200. | Tropical Animal Health and Production                         | 02 |
| 201. | Vegetation History and Archaeobotany                          | 02 |
| 202. | Water History   | 02 |
| 203. | Water Quality, Exposure and Health                            | 05 |
| 204. | Water Resources   | 08 |
| 205. | Water Resources Management                                    | 30 |
| 206. | Water, Air and Soil Pollution                                 | 08 |
| 207. | Wetlands  | 01 |
| 208. | Wetlands Ecology and Management                               | 05 |
| 209. | World Journal of Microbiology and Biotechnology               | 01 |

## **Details of Reports on Ganga Basin**

| S.No | Organisation | Number of |
|------|--------------|-----------|
|------|--------------|-----------|

|     |  | Reports |
|-----|--|---------|
| 1.  | A. F. Ferguson and Company, New Delhi                            | 01      |
| 2.  | Actionaid Association, New Delhi                                 | 01      |
| 3.  | Adani Power (Jharkhand ) Limited                                 | 01      |
| 4.  | Agrinet Solutions  | 01      |
| 5.  | Agro- Economic Research Centre for Madhya Pradesh and            | 01      |
|     | Chhattisgarh, Jawaharlal Nehru Krishi Vishwa Vidyalaya,          |         |
|     | Jabalpur (Madhya Pradesh)  |         |
| 6.  | Agro-Economic Research Centre, West Bengal                       | 01      |
| 7.  | All India Disaster Mitigation Institute                          | 01      |
| 8.  | All-India Soil and Land Use Survey, Indian Agricultural Research | 01      |
|     | Institute, New Delhi, India                                      |         |
| 9.  | Alternate Hydro Energy Centre, Indian Institute of Technology,   | 04      |
|     | Roorkee  |         |
| 10. | American White Water   | 01      |
| 11. | Aqua-Air Environmental Engineers Private Limited                 | 01      |
| 12. | Archaeological Survey of India, Government of India              | 03      |
| 13. | Ashoka Trust for Research in Ecology and The Environment         | 01      |
| 14. | Asian Development Bank   | 04      |
| 15. | Asian Development Bank, Government of India                      | 01      |
| 16. | Asian Development Bank, Government of Rajasthan                  | 01      |
| 17. | Asian Institute of Transport Development, New Delhi, India       | 01      |
| 18. | Assocham, India  | 01      |
| 19. | Betwa River Board, Jhansi  | 01      |
| 20. | Bharati Vidyapeeth University, College of Engineering, Pune      | 01      |
| 21. | Bhargava Agricultural Laboratory, Department of Botany,          | 01      |
|     | University of Allahabad, Allahabad, Uttar Pradesh, India         |         |
| 22. | Bhopal Municipal Corporation                                     | 01      |
| 23. | Bihar Government   | 01      |
| 24. | Bihar State Disaster Management Authority                        | 02      |
| 25. | Bihar State Hydroelectric Power Corporation                      | 01      |
| 26. | Bihar State Pollution Control Board, Patna, Department of        | 01      |
|     | Environment and Forest, Govt. of Bihar                           |         |
| 27. | Bihar State Road Development Corporation for the Asian           | 01      |
|     | Development Bank   |         |
| 28. | Bihar State Road Development Corporation Ltd.                    | 02      |
| 29. | Bihar State Roads Development Corporation Limited,               | 01      |
|     | Government of India  |         |

| 30. | Birbal Sahni Institute of Palaeobotany, Lucknow                  | 01 |
|-----|--|----|
| 31. | Bombay Natural History Society                                   | 01 |
| 32. | British Geological Survey  | 01 |
| 33. | Bundelkhand Institute of Engineering and Technology, Jhansi,     | 01 |
|     | India  |    |
| 34. | Center for Ecological Economics and Natural Resources, Institute | 01 |
|     | for Social and Economic Change                                   |    |
| 35. | Center for Environment and Development Studies, Jaipur and Jal   | 01 |
|     | Bhagirathi Foundation, Jodhpur                                   |    |
| 36. | Center for Seismology, Ministry of Earth Sciences, Government    | 01 |
|     | of India   |    |
| 37. | Central Board of Irrigation                                      | 02 |
| 38. | Central Board of Irrigation and Power                            | 03 |
| 39. | Central Electricity Authority                                    | 01 |
| 40. | Central Electricity Authority                                    | 01 |
| 41. | Central Electricity Authority, Ministry of Power, Government of  | 01 |
|     | India  |    |
| 42. | Central Electricity Authority, New Delhi                         | 01 |
| 43. | Central Empowered Committee                                      | 01 |
| 44. | Central Ground Water Board                                       | 03 |
| 45. | Central Ground Water Board Ministry of Water Resources,          | 89 |
|     | Government of India  |    |
| 46. | Central Ground Water Board, Ministry of Water Resources, River   | 13 |
|     | Development and Ganga Rejuvenation, Government of India          |    |
| 47. | Central Ground Water Board, Uttaranchal Region, Dehradun         | 01 |
| 48. | Central Inland Fisheries Research Institute                      | 02 |
| 49. | Central Inland Fisheries Research Institute (Indian Council of   | 01 |
|     | Agricultural Research) Barrackpore, Kolkata                      |    |
| 50. | Central Inland Fisheries Research Institute, Allahabad, India    | 01 |
| 51. | Central Inland Fisheries Research Institute, Barrackpore         | 04 |
| 52. | Central Mine Planning and Design Institute Limited               |    |
| 53. | Central Mine Planning and Research Institute Limited, Gondwana   | 01 |
|     | Place, Kanke Road, Ranchi  |    |
| 54. | Central Pollution Control Board                                  | 10 |
| 55. | Central Pollution Control Board Ministry of Environment, Forests | 01 |
|     | & Climate Change   |    |
| 56. | Central Pollution Control Board, Government of India             | 03 |
| 57. | Central Pollution Control Board, Ministry of Environment and     | 15 |

|            | Forests, Government of India   |          |
|------------|--|----------|
| 58.        | Central Vigilance Commission, New Delhi  | 01       |
| 59.        | Central Water and Power Research Station   | 01       |
| 60.        | Central Water Commission   | 10       |
| 61.        | Central Water Commission and Central Ground Water Board.   |          |
| 62.        | Central Water Commission Government of India   | 01       |
| 63.        | Central Water Commission International Impact Assessment   | 01       |
|            | Directorate  |          |
| 64.        | Central Water Commission, India Meteorological Department  | 02       |
| 65.        | Central Water Commission, Central Ground Water Board   | 01       |
| 66.        | Central Water Commission, Government of India  | 04       |
| 67.        | Central Water Commission, Inter State Matters Directorate, New                                     | 03       |
|            | Delhi  |          |
| 68.        | Central Water Commission, Ministry of Water Resources  | 02       |
| 69.        | Central Water Commission, Ministry of Water Resources,   | 04       |
|            | Government of India  |          |
| 70.        | Central Water Commission, New Delhi  | 01       |
| 71.        | Central Waterways Irrigation and Navigation Commission   |          |
| 72.        | Centre for Ecological Services Management, Indian Institute of                                     | 01       |
|            | Forest Management, Bhopal  |          |
| 73.        | Centre for Ecology and Hydrology, UK   | 01       |
| 74.        | Centre for Environmental Sciences School of Earth, Biological                                      | 01       |
|            | and Environmental Sciences Central University of Bihar, BIT  |          |
|            | Campus, Patna  |          |
| 75.        | Centre for Inter-Disciplinary Studies of Mountain and Hill   | 01       |
|            | Environment University of Delhi, Delhi   |          |
| 76.        | Centre for Resource and Environmental Studies, Australian  | 01       |
|            | National University, Canberra, Australia   |          |
| 77.        | Centre for Science and Environment   | 02       |
| 78.        | Centre for Science and Environment, New Delhi  | 04       |
| 79.        | Centre of Advanced Study in Botany, Banaras Hindu University,                                      | 01       |
|            | Varanasi   |          |
| 80.        | CGIAR Challenge Program on Water and Food  | 01       |
|            |  |          |
| 81.        | Chambal Betwa Basin Water Resources Deptt. Bhopal (M.P.)   | 01       |
| 81.<br>82. |  | 01<br>03 |
|            | Chambal Betwa Basin Water Resources Deptt. Bhopal (M.P.)   |          |
| 82.        | Chambal Betwa Basin Water Resources Deptt. Bhopal (M.P.) Chandragupt Institute of Management Patna | 03       |

|      | University, Srinagar, Garhwal, India   |    |
|------|--|----|
| 86.  | Communication Technology Laboratory, ETHZ  | 01 |
| 87.  | Consortium of 7 "Indian Institute of Technologies (IITs)                                 | 65 |
| 88.  | Consultative Group for International Agricultural Research                               | 01 |
| 89.  | Consulting Engineering Services (India) Private Limited                                  | 01 |
| 90.  | Country Representative the Asia Foundation and Bangladesh Centre for Advanced Studies    | 01 |
| 01   |  | 01 |
| 91.  | Central Pollution Control Bord ENVIS Ganga Bulletin                                      |    |
| 92.  | CTI Engineering International Co. Ltd.   | 01 |
| 93.  | Dalal Mott Macdonald (formerly Dalal Consultants and Engineers Limited)                  | 01 |
| 94.  | Dam Safety Organisation, Central Water Commission  | 01 |
| 95.  | Desh Bandhu & Manu Gupta Foundation  | 01 |
| 96.  | Defence Terrain Research Laboratory, DRDO, Metcalfe House, Delhi                         | 01 |
| 97.  | Delhi Urban Art Commission   | 01 |
| 98.  | Department of Agriculture, Chhattisgarh  |    |
| 99.  | Department of Agriculture, Cooperation and Farmer's Welfare,                             | 01 |
|      | Ministry of Agriculture and Farmer's Welfare, Government of                              |    |
|      | India  |    |
| 100. | Department of Agriculture, Uttar Pradesh   | 02 |
| 101. | Department of Aquaculture Karnataka Veterinary, Animal and                               |    |
|      | Fisheries Sciences University College of Fisheries Kankanady,                            |    |
|      | Mangalore, India   |    |
| 102. | Department of Biochemistry, Shivaji College, University of                               | 01 |
|      | Delhi, New Delhi, India Guru Gobind Singh Indraprastha                                   |    |
|      | University, New Delhi, India   |    |
| 103. | Department of Botany, Hemvati Nandan Bahuguna Garhwal                                    | 01 |
|      | University, Srinagar Garhwal, Uttrakhand, India  |    |
| 104. | Department of Botany, Harish Chandra Post Graduate College,                              | 01 |
|      | Varanasi, Uttar pradesh  |    |
| 105. | Department of Botany, University of Allahabad, Allahabad, Uttar                          | 01 |
|      | Pradesh, India   |    |
| 106. | Department of Chemical Engineering, Harcourt Butler Technical                            | 01 |
|      |  |    |
|      | University, Kanpur, India  |    |
| 107. | University, Kanpur, India  Department of Chemistry, Galgotias College of Engineering and | 01 |
| 107. |  | 01 |

|      | of Cincinnati, Cincinnati, OH, USA and Faculty of Informatics    |    |
|------|--|----|
|      | and Communication, Central Queensland Uni6ersity,                |    |
|      | Rockhampton, Australia   |    |
| 109. | Department of Civil Engineering, Indian Institute of Technology  | 03 |
|      | Delhi  |    |
| 110. | Department of Civil Engineering, Indian Institute of Technology, | 01 |
|      | Varanasi, India  |    |
| 111. | Department of Drinking Water and Sanitation, Ministry of Rural   | 01 |
|      | Development, Government of India                                 |    |
| 112. | Department of Earth Sciences, Indian Institute of Technology,    | 01 |
|      | Roorkee, India   |    |
| 113. | Department of Earth Sciences, University of Rochester Rochester, | 01 |
|      | New York, USA  |    |
| 114. | Department of Economics, Ca' Foscari University of Venice,       | 01 |
|      | Cannaregio, Venice, Italy  |    |
| 115. | Department of Economics, Göteborg University, Göteborg,          | 01 |
|      | Sweden   |    |
| 116. | Department of Environment, Government of India                   | 01 |
| 117. | Department of Environment, Ministry of Environment and           | 01 |
|      | Forests, Government of the People's Republic of Bangladesh       |    |
| 118. | Department of Environment, Science and Technology,               | 04 |
|      | Government of Himachal Pradesh                                   |    |
| 119. | Department of Environmental Science, Babasaheb Bhimrao           | 01 |
|      | Ambedkar University, lucknow                                     |    |
| 120. | Department of Fertilizers, Ministry of Chemicals & Fertilizers,  | 01 |
|      | Government of India  |    |
| 121. | Department of Fisheries, Government of Uttar Pradesh, Lucknow    | 01 |
| 122. | Department of Forestry and Natural Resources, Hemvati nandan     | 01 |
|      | Bahuguna Garhwal University, Srinagar (Garhwal), Uttarakhand,    |    |
|      | India  |    |
| 123. | Department of Geo-Engineering, College of Engineering, Andhra    | 01 |
|      | University, Visakhapatnam, India                                 |    |
| 124. | Department of Geography and Environment, Jahangirnagar           | 01 |
|      | University, Dhaka, Bangladesh                                    |    |
| 125. | Department of Geography and Environmental Science, Carman        | 01 |
|      | Residential and Day School, Dehradun, India                      |    |
| 126. | Department of Geography, Habra S.C. Mahavidyalaya, West          | 01 |
|      |  |    |

| 127. | Department of Geography, University of North Bengal, India       | 01 |
|------|--|----|
| 128. | Department of Geology, Presidency University, Kolkata, India     | 01 |
| 129. | Department of Irrigation, Jhansi                                 | 01 |
| 130. | Department of Justice, Government of India,                      | 01 |
| 131. | Department of Land Development and Water Resources,              | 01 |
|      | Government of Uttar Pradesh                                      |    |
| 132. | Department of Landscape Architecture University of Illinois at   | 01 |
|      | Urbana Champaign, USA  |    |
| 133. | Department of Microbiology and Fermentation Technology, Sam      | 01 |
|      | Higgin Bottom Institute of Agriculture, Technology and Sciences, |    |
|      | Allahabad, India   |    |
| 134. | Department of Microbiology, Montana State University,            | 01 |
|      | Bozeman, Montana, USA  |    |
| 135. | Department of Microbiology, SBS Post Graduate Institute of Bio-  | 01 |
|      | Medical Sciences and Research, Dehradun, Uttarakhand, India      |    |
| 136. | Department of Mines and Geology, Government of India             | 01 |
| 137. | Department of Mines and Geology, Jhalawar, Government of         | 01 |
|      | Rajasthan  |    |
| 138. | Department of Operations Asia and Middle East                    | 01 |
| 139. | Department of Planning, Government of Rajasthan & Institute of   | 01 |
|      | Development Studies, Jaipur                                      |    |
| 140. | Department of Rural Development, Government of Himachal          | 01 |
|      | Pradesh  |    |
| 141. | Department of Rural Development, Ministry of Rural               | 01 |
|      | Development, Government of India                                 |    |
| 142. | Department of Science and Technology Ministry of Science and     | 01 |
|      | Technology, Government of India                                  |    |
| 143. | Department of the Interior, United States Geological Survey      | 01 |
| 144. | Department of Tourism Government of India                        | 01 |
| 145. | Department of Tourism, Ministry of Tourism and Culture,          | 02 |
|      | Government of India  |    |
| 146. | Department of Water Resources                                    | 01 |
| 147. | Department of Water Resources Development and Management,        | 01 |
|      | Indian Institute of Technology, Roorkee, India                   |    |
| 148. | Department of Water Resources, Government of India               | 01 |
| 149. | Department of Zoology and Biotechnology, Hemvati Nandan          | 01 |
|      |  |    |
|      | Bahuguna Garhwal University Srinagar                             |    |

|      | T   |    |
|------|---|----|
|      | Kangri University, Haridwar, India                              |    |
| 151. | Department of Zoology Uttaranchal College of Science and        | 01 |
|      | Technology, Dehradun  |    |
|      | Department of Zoology and Environmental Sciences Gurukula       |    |
|      | Kangri University, Haridwar, India                              |    |
| 152. | Department of Zoology, Bidhannagar College, Kolkata, West       | 01 |
|      | Bengal, India   |    |
| 153. | Department of Zoology, Govt. SKN (PG) College Mauganj,          | 01 |
|      | A.P.S University, Rewa, India                                   |    |
| 154. | Department of Zoology, Harish Chandra post Graduate College,    | 01 |
|      | Varanasi, India   |    |
| 155. | Department-Related Parliamentary Standing Committee on          | 01 |
|      | Transport, Tourism and Culture, Parliament of India Rajya Sabha |    |
| 156. | Departments of Public Works/Water Resources/Public Health       | 01 |
|      | Engineering   |    |
| 157. | Dept. of Applied Sciences and Humanities, College of            | 01 |
|      | Engineering, Teerthanker Mahaveer University, Moradabad, India  |    |
| 158. | Development Alternatives  | 01 |
| 159. | Development and Planning Department, Government of West         | 05 |
|      | Bengal  |    |
| 160. | Development Implementation and Operation of Flood               | 01 |
|      | Management Information System                                   |    |
| 161. | Development Support Centre                                      | 01 |
| 162. | DHI (India) Water and Environment                               | 01 |
| 163. | Directorate of Census Operations Madhya Pradesh                 | 01 |
| 164. | Directorate of Census Operations, Rajasthan                     | 01 |
| 165. | Directorate of Cold Water Fisheries Research                    | 01 |
| 166. | Directorate of Geology and Mining Mineral Resources             | 01 |
|      | Department Govt. of Chhattisgarh                                |    |
| 167. | Directorate of Geology and Mining, Chhattisgarh                 | 01 |
| 168. | Disaster Management Department, Government of Bihar             | 01 |
| 169. | Disaster Management Section, Burdwan District                   | 01 |
| 170. | District Administration, Chhindwara School of Good Governance   | 01 |
|      | and Policy Analysis, Government of Madhya Pradesh, Bhopal       |    |
| 171. | District Planning Committee, Government of Uttarpradesh         | 01 |
| 172. | District Rural Development Agency, Government of Himachal       | 01 |
|      | Pradesh   |    |
|      |   |    |

|      | T  |    |
|------|--|----|
|      | University, Allahabad, India                                   |    |
| 174. | Dr Yashvant Singh Parmar University of Horticulture and        | 01 |
|      | Forestry   |    |
| 175. | Dr Yashvant Singh Parmar University of Horticulture and        | 01 |
|      | Forestry Regional Centre, National Afforestation and Eco-      |    |
|      | Development Board  |    |
| 176. | Earthscan Publications Ltd, London                             | 01 |
| 177. | Ecole Nationale Supérieure d'Architecture de Paris-Belleville, | 01 |
|      | Rebeval, Paris, France   |    |
| 178. | Eia Consultant Organization                                    | 01 |
| 179. | Employment-intensive Investment Branch, International Labour   | 01 |
|      | office, Geneva   |    |
| 180. | Energy Department, Government of Uttarakhand                   | 01 |
| 181. | Engineering and Technological Services, Delhi                  | 01 |
| 182. | Engineering Geosciences Group, Department of Civil             | 01 |
|      | Engineering, Indian Institute of Technology Kanpur, India      |    |
| 183. | Env Developmental Assistance Systems (India) Pvt Ltd           | 01 |
| 184. | Environment and Forests Division and Water Resources Division, | 01 |
|      | Planning Commission, Government of India                       |    |
| 185. | Environment Department, Government of West Bengal              | 01 |
| 186. | Environment Management Division                                | 01 |
| 187. | Environmental Defense  | 01 |
| 188. | Environmental Engineering Department, Delhi Technological      | 01 |
|      | University, Delhi, India                                       |    |
| 189. | Environmental Science and Policy                               | 01 |
| 190. | Environmental Science: Processes and Impacts                   | 01 |
| 191. | ENVIS Center: Jharkhand, Status of Environment and Related     | 01 |
|      | Issues   |    |
| 192. | EQMS India Pvt. Ltd. India                                     | 06 |
| 193. | European Business and Technology Centre                        | 01 |
| 194. | Farmer Producer Organizations, Ministry of Agriculture,        | 01 |
|      | Government of India  |    |
| 195. | Fisheries and Aquaculture Department                           | 01 |
| 196. | Flood Forecasting and Warning Centre Bangladesh.               | 01 |
|      | Water Development Board, Dhaka, Bangladesh                     |    |
| 197. | Flood Management Improvement Support Centre, Bihar             | 01 |
| 198. | Food and Agriculture Organization of The United Nations        | 02 |
| 199. | Food and Agriculture Organization of the United Nations, Rome  | 01 |

| 200. | Forest Department, Government of Madhya Pradesh                  | 01 |
|------|--|----|
| 201. | Forest Ecology and Environment Division, Forest Research         | 01 |
|      | Institute, I.C.F.R.E. Dehradun, Uttarakhand, India               |    |
| 202. | Forest Research Institute, Dehradun                              | 01 |
| 203. | GAIL (India) Limited   | 02 |
| 204. | Gandhi Manav Kalyan Society                                      | 01 |
| 205. | Ganga Flood Control Commission                                   | 01 |
| 206. | Ganga Flood Control Commission, Ministry of Water Resources,     | 01 |
|      | Government of India  |    |
| 207. | Ganga Flood Control Commission, Ministry of Water Resources,     | 01 |
|      | River, Development and Ganga Rejuvenation, Government of         |    |
|      | India,   |    |
| 208. | Ganga Pollution Control Unit, Uttar Pradesh Jal Nigam            | 01 |
| 209. | Gangetic Dolphin Research and Conservation Program, Aaranyak     | 01 |
|      | Survey, Beltola, Guwahati, Assam, India                          |    |
| 210. | Geological Survey of India, Calcutta.                            | 01 |
| 211. | Geological Survey of India, Northern Region, Lucknow             | 01 |
| 212. | GHK Consulting Limited, UKG in association With Stup             | 01 |
|      | Consultants P. Ltd., India, and castalia Strategic Advisors, USA |    |
| 213. | GKSS Research Center, LOICZ International Project Office,        | 01 |
|      | Institute for Coastal Research Max-Planck-Strasse, Geesthacht,   |    |
|      | Germany  |    |
| 214. | Global Water Forum   | 01 |
| 215. | Global Water Partnership – South Asia (GWP–SAS)                  | 01 |
| 216. | Government Laboratory, Agra, India                               | 01 |
| 217. | Government of Bihar  | 05 |
| 218. | Government of Bihar World Bank Global Facility for Disaster      | 01 |
|      | Reduction and Recovery   |    |
| 219. | Government of Bihar, World Bank                                  | 01 |
| 220. | Government of Chhattisgarh                                       | 01 |
| 221. | Government of Haryana  | 01 |
| 222. | Government of Himachal Pradesh                                   | 01 |
| 223. | Government of India  | 06 |
| 224. | Government of India Planning Commission, New Delhi               | 01 |
| 225. | Government of India, Central Board of Irrigation                 | 01 |
| 226. | Government of India, Central Water Commission                    | 02 |
| 227. | Government of India, Central Water Commission, Basin Planning    | 01 |
|      |  |    |

| 228. | Government of India, Central Water Commission, Dam Safety      | 01 |
|------|--|----|
|      | Organization, New Delhi  |    |
| 229. | Government of India, Central Water Commission, Environmental   | 05 |
|      | Management Directorate   |    |
| 230. | Government of India, Governments of Punjab, Madhya Pradesh     | 02 |
|      | and Tamil Nadu, Asian Development Bank                         |    |
| 231. | Government of India, Ministry of Environment, Forests and      | 01 |
|      | Climate Change   |    |
| 232. | Government of India, Ministry of Power                         | 02 |
| 233. | Government of India, Ministry of Power, Central Electricity    | 01 |
|      | Authority  |    |
| 234. | Government of India, Ministry of Railways                      | 01 |
| 235. | Government of India, Ministry of Statistics and Program        | 01 |
|      | Implementation, Infrastructure and Project Monitoring Division |    |
| 236. | Government of India, Ministry of Tribal Affairs                | 01 |
| 237. | Government of India, Ministry of Water Resources               | 10 |
| 238. | Government of India, Ministry of Water Resources Central       | 01 |
|      | Ground Water Board   |    |
| 239. | Government of India, Ministry of Water Resources Ministry of   | 01 |
|      | Water Resources  |    |
| 240. | Government of India, Ministry of Water Resources, Bansagar     | 03 |
|      | Control Board  |    |
| 241. | Government of India, Ministry of Water Resources, Central      | 01 |
|      | Water Commission, Dam Safety Organisation                      |    |
| 242. | Government of India, Ministry of Water Resources, Central      | 01 |
|      | Water Commission   |    |
| 243. | Government of India, Ministry of Water Resources, Ganga Flood  | 04 |
|      | Control Commission   |    |
| 244. | Government of India, Ministry of Water Resources, New Delhi    | 05 |
| 245. | Government of India, Ministry of Water Resources, River        | 05 |
|      | Development and Ganga Rejuvenation, New Delhi                  |    |
| 246. | Government of India, Ministry of Water Resources, River        | 01 |
|      | Development and Ganga Rejuvenation, Farakka Barrage Project    |    |
| 247. | Government of India, New Delhi                                 | 03 |
| 248. | Government of India, Planning Commission, New Delhi            | 04 |
| 249. | Government of Jharkhand  | 01 |
| 250. | Government of Jharkhand, Department of Mines and Geology       | 01 |
| 251. | Government of Madhya Pradesh                                   | 15 |

| 252. | Government of Madhya Pradesh for the Asian Development Bank    | 01 |
|------|--|----|
| 253. | Government of Madhya Pradesh Water Resources Department        | 01 |
| 254. | Government of Madhya Pradesh, Bhopal                           | 01 |
| 255. | Government of Madhya Pradesh, Madhya Pradesh Water Sector      | 01 |
|      | Restructuring Project  |    |
| 256. | Government of Madhya Pradesh, the Asian Development Bank       | 01 |
| 257. | Government of Madhya Pradesh, Urban Development and            | 01 |
|      | Environment Department, Environmental Planning and             |    |
|      | Coordination Organization (EPCO), MP State Knowledge           |    |
|      | Management Centre on Climate Change                            |    |
| 258. | Government of Nepal, Ministry of Home Affairs                  | 01 |
| 259. | Government of Nepal, Ministry of Water Resources, Department   | 01 |
|      | of Irrigation, Planning, Design, and Monitoring and Evaluation |    |
|      | Division, Jawalakhel, Lalitpur                                 |    |
| 260. | Government of Rajasthan  | 03 |
| 261. | Government of Rajasthan, Jaipur                                | 02 |
| 262. | Government of Rajasthan, NCR Planning and Monitoring Cell,     | 01 |
|      | Jaipur, Rajasthan  |    |
| 263. | Government of Rajasthan, Planning Department                   | 01 |
| 264. | Government of Rajasthan, Rajasthan Urban Infrastructure        | 01 |
|      | Development Project  |    |
| 265. | Government of Rajasthan, State Water Resources Planning        | 02 |
|      | Department   |    |
| 266. | Government of Uttar Pradesh                                    | 05 |
| 267. | Government of Uttar Pradesh, Irrigation Department             | 01 |
| 268. | Government of Uttarakhand                                      | 03 |
| 269. | Government of West Bengal                                      | 05 |
| 270. | Government of West Bengal, Directorate of Forests              | 01 |
| 271. | Government of West Bengal, Government of India                 | 01 |
| 272. | Government of West Bengal, Irrigation and Waterways            | 01 |
|      | Directorate  |    |
| 273. | Govt. of Chhattisgarh  | 01 |
| 274. | Govt. of Rajasthan   | 01 |
| 275. | Govt. of Uttarakhand   | 01 |
| 276. | Gramin Vikas Sewa Sanstha                                      | 01 |
| 277. | Greenpeace   | 01 |
| 278. | Greenpeace India Society                                       | 01 |
| 279. | Ground Water Governance  | 01 |

| 280. | Haryana Community Forestry Project                             | 01 |
|------|--|----|
| 281. | Haryana Space Application Centre, Deptt. of Science and        | 01 |
|      | Technology, Govt. of Haryana                                   |    |
| 282. | Haryana Water Pollution Control Board                          | 01 |
| 283. | Himachal Pradesh Government                                    | 01 |
| 284. | Himachal Pradesh Power Corperation Limited                     | 02 |
| 285. | Himachal Pradesh University                                    | 01 |
| 286. | Himalayan Forest Research Institute in Association With Mantec | 01 |
|      | Consultants Pvt. Ltd. for Himachal Pradesh Power Corporation   |    |
|      | Ltd  |    |
| 287. | Himalayan Institute for Environment, Ecology and Development   | 02 |
| 288. | Himalayan Investment Trust                                     | 01 |
| 289. | Himmotthan, Uttarakhand  | 01 |
| 290. | Hindustan Construction Company's                               | 02 |
| 291. | Housing and Environment Department, Government of Madhya       | 01 |
|      | Pradesh  |    |
| 292. | Hydro Planning & Investigation Division, Central Electricity   | 01 |
|      | Authority  |    |
| 293. | Hydro Project Monitoring Division, New Delhi                   | 01 |
| 294. | Hydrological Data Directorate, Information Systems             | 02 |
|      | Organisation, Central Water Commission, New Delhi              |    |
| 295. | Hydrology and Earth System Sciences                            | 01 |
| 296. | International Association for Hydro-Environment Engineering    | 01 |
|      | and Research World Congress                                    |    |
| 297. | IBM Research   | 01 |
| 298. | ICAR – Central Inland Fisheries Research Institute             | 02 |
| 299. | ICAR - National Bureau of Fish Genetic Resources               | 01 |
| 300. | ICAR Research Complex for Eastern Region                       | 01 |
| 301. | IL and FS Environmental Infrastructure and Services Limited    | 01 |
| 302. | Independent Power Producer's Association Nepal, Confederation  | 03 |
|      | of Indian Industry   |    |
| 303. | India Climate Justice  | 01 |
| 304. | India Environment Portal                                       | 01 |
| 305. | India Infrastructure Research, New Delhi                       | 01 |
| 306. | India Tourism Development Corporation, TLC Marketing Pvt.      | 01 |
|      | Ltd., Deloitte Touche Tohmatsu India Private Limited           |    |
| 307. | India Water Partnership and European Commission                | 01 |
| 308. | India Water Portal   | 01 |

| 309. | Indian Agricultural Research Institute                          | 01 |
|------|---|----|
| 310. | Indian Centre for CSR   | 01 |
| 311. | Indian Council for Research on International Economic Relations | 02 |
| 312. | Indian Council of Social Science Research                       | 02 |
| 313. | Indian Environmental Society                                    | 01 |
| 314. | Indian Farm Forestry Development Cooperative Limited            | 01 |
| 315. | Indian Institute of Management Vastrapur, Ahmedabad             | 02 |
| 316. | Indian Institute of Management, Ahemdabad                       | 02 |
| 317. | Indian Institute of Remote Sensing, Deptt. of Space, Government | 01 |
|      | of India, Dehradun, Uttrakhand, India                           |    |
| 318. | Indian Institute of Technology Kanpur India                     | 01 |
| 319. | Indian Institute of Technology, Kharagpur, India                | 01 |
| 320. | Indian Institute of Technology, Madras                          | 01 |
| 321. | Indian Institute of Technology, Roorkee                         | 01 |
| 322. | Indian Institute of Tropical Meteorology Pune, India            | 01 |
| 323. | Indian Institutes of Technology                                 | 01 |
| 324. | Indian National Committee on Ground Water, Central Ground       | 01 |
|      | Water Board (CGWB), Ministry of Water Resources                 |    |
| 325. | Indian Railway Institute of Civil Engineering                   | 01 |
| 326. | Information Technology Directorate, Water Planning and Projects | 04 |
|      | Wing, Central Water Commission                                  |    |
| 327. | Infrastructure Development Finance Company, Oxford University   | 01 |
|      | Press, Delhi, India   |    |
| 328. | Infrastructure Development Finance Company, Delhi               | 01 |
| 329. | Infrastructure Professionals Enterprise (P) Ltd                 | 01 |
| 330. | Inland Waterways Authority of India                             | 01 |
| 331. | Inland Waterways Authority of India, Ministry of Shipping,      | 01 |
|      | Government of India   |    |
| 332. | INRM Consultants Pvt. Ltd                                       | 01 |
| 333. | Institute of Development Studies, Jaipur                        | 01 |
| 334. | Integrated Spatial Analytics Consultants, Delhi, India          | 01 |
| 335. | Inter - Ministerial Central Team                                | 03 |
| 336. | International Centre for Integrated Mountain Development        | 01 |
| 337. | International Centre for Water Hazard and Risk Management,      | 01 |
|      | PWRI, Tsukuba, Japan  |    |
| 338. | International Commission on Irrigation and Drainage             | 01 |
| 339. | International Energy Agency                                     | 01 |

| 340. | International Institute for Geo-Information Science and Earth       | 01 |
|------|---|----|
| 340. | Observation Enschede, the Netherland and Indian Institute of        | 01 |
|      | Remote Sensing (NRSA) Dehradun, India                               |    |
| 341. | International Irrigation Management Institute                       | 02 |
| 342. | International Journal of Scientific and Technology Research         | 01 |
| 343. | International Research Institute for Climate Prediction, Columbia   | 01 |
| 343. | University, USA   | U1 |
| 344. | International Resources Group                                       | 02 |
| 345. | International Resources Group (IRG), Washington                     | 01 |
| 346. | International Union for Conservation of Nature and Natural Resource | 01 |
| 347. | International Water Management Institute                            | 07 |
| 348. | International Water Management Institute, Colombo, Sri Lanka        | 05 |
| 349. | International Water Management Institute, India and International   | 01 |
|      | Water Management Institute, Sri Lanka                               |    |
| 350. | International Water Management Institute, New Delhi, India and      | 01 |
|      | University of Wyoming, Wyoming, USA                                 |    |
| 351. | International Workshop on Sustainability and Water Quality,         | 01 |
|      | Delhi, India  |    |
| 352. | Investigation Division, Water Resources Department, Garhwa,         | 01 |
|      | Government of Jharkhand   |    |
| 353. | IOSR Journal of Pharmacy and Biological Sciences                    | 01 |
| 354. | IPE Global Pvt.Limited  | 01 |
| 355. | IRG Systems South Asia Pvt. Ltd.                                    | 02 |
| 356. | Irrigation & Waterways Department, Government of West Bengal        | 03 |
| 357. | Irrigation and Power Research Institute, Punjab, Amritsar           | 01 |
| 358. | Irrigation and Water  | 01 |
| 359. | Irrigation and Water Resources Department, Chandigarh               | 01 |
| 360. | Irrigation Department of Bihar                                      | 01 |
| 361. | Irrigation Department, Uttar pradesh                                | 01 |
| 362. | Irrigation Management Organisation, Water Management                | 03 |
|      | Directorate   |    |
| 363. | Irrigation Research Institute, Roorkee, Uttarakhand                 | 01 |
| 364. | IUCN Asia Regional office; IUCN Bangladesh Country office;          | 01 |
|      | IUCN India Country office; IUCN Gland, Switzerland                  |    |
| 365. | IUCN, Gland, Switzerland, and Cambridge, UK                         | 01 |
| 366. | IVRCL Limited   | 01 |

| 367. | Jaiprakash Associates Limited                                 | 02 |
|------|---|----|
| 368. | Jal Bhagirathi Foundation                                     | 01 |
| 369. | Jalsrot Vikas Sanstha (JVS), GWP, Nepal                       | 01 |
| 370. | Janhit Foundation, Meerut, India                              | 01 |
| 371. | Japan Bank for International Cooperation (JBIC), Nippon Koei  | 01 |
|      | Co., Ltd.   |    |
| 372. | Japan International Cooperation Agency Yachiyo Engineering    | 02 |
|      | Co., Ltd.   |    |
| 373. | Jawaharlal Nehru National Urban Renewal Mission               |    |
| 374. | Jharkhand Renewable Energy Development Agency                 | 01 |
| 375. | Jharkhand Space Application Centre                            | 02 |
| 376. | Jharkhand State Team, Government                              | 01 |
| 377. | Jharkhand State Watershed Mission, Rural Development          | 02 |
|      | Department  |    |
| 378. | Joint Plant Committee, Ministry of Steel, Government of India | 01 |
| 379. | JPS Associates (p) ltd.                                       | 01 |
| 380. | K. Banerjee Centre of Atmospheric and Ocean Studies, IIDS     | 01 |
|      | University of Allahabad                                       |    |
| 381. | Kalpataru Power Transmission Limited                          | 01 |
| 382. | Kalpavrishk Environmental Action Group                        | 01 |
| 383. | Kathmandu Forestry College and the Himalaya, Kathmandu,       | 01 |
|      | Nepal   |    |
| 384. | LNC (Multi-Disciplinary Consultancy Organisation)             | 01 |
| 385. | M/S Calleis Realtech Private Limited, Yamunanagar, Haryana    | 01 |
| 386. | M/S Shree Cement Limited                                      | 01 |
| 387. | M/S Welspun Energy Up Pvt. Ltd.                               | 01 |
| 388. | Madhya Pradesh Biodiversity Board                             | 02 |
| 389. | Madhya Pradesh Forest Department                              | 01 |
| 390. | Madhya Pradesh Road Development Corporation, Asian            | 02 |
|      | Development Bank.   |    |
| 391. | Madhya Pradesh Urban Development Company, Government of       | 02 |
|      | Madhya Pradesh, Asian Development Bank                        |    |
| 392. | Mantec Consultants Private Limited                            | 02 |
| 393. | Marine Resources Assessment Group Ltd.                        | 01 |
| 394. | Max - Planck - Institute for Meteorologie, Hamburg            | 01 |
| 395. | MECON Limited, Ranchi   | 01 |
| 396. | Megh Pyne Abhiyan (MPA)                                       | 01 |
| 397. | Mewar University Rajasthan, India                             | 01 |

| 398.         | Mineral Exploration Corporation Limited, Nagpur, Ramky Enviro   | 01 |
|--------------|---|----|
|              | Engineers Limited, Hyderabad  |    |
| 399.         | Mineral Resources Department  | 01 |
| 400.         | Ministry of Environment,Forest and Climate Change   | 01 |
| 401.         | Ministry of Agriculture and Farmers Welfare Department of   | 01 |
|              | Agriculture, Cooperation and Farmers Welfare  |    |
| 402.         | Ministry of Agriculture and Food Processing Industries,   | 01 |
|              | Government of India   |    |
| 403.         | Ministry of Agriculture, Government of India  | 01 |
| 404.         | Ministry of Drinking Water and Sanitation, Government of India  | 02 |
| 405.         | Ministry of Energy, Government of India, New Delhi  | 01 |
| 406.         | Ministry of Environment and Forest  | 01 |
| 407.         | Ministry of Environment and Forest Government of India  | 13 |
| 408.         | Ministry of Environment and Forests, Forest Conservation  |    |
|              | Division of Ministry of Environment and Forest  |    |
| 409.         | Ministry of Environment and Forests, National River   | 01 |
|              | Conservation Directorate, New Delhi   |    |
| 410.         | Ministry of Environment and Forests, New Delhi  | 01 |
| 411.         | Ministry of Environment and Forests, Regional Office (Western),   | 01 |
|              | Forest Conservation Division of Ministry of Environment and   |    |
|              | Forest  |    |
| 412.         | Ministry of Environment, Forests and Climate Change,  | 06 |
|              | Government of India   |    |
| 413.         | Ministry of External Affairs, Government of India   | 01 |
| 414.         | Ministry of Finance, Government of India  | 03 |
| 415.         | Ministry of Forests and Soil Conservation, Government of Nepal  | 01 |
| 416.         | Ministry of Home Affairs Government of India  | 03 |
| 417.         | Ministry of Home Affairs, Government of Nepal   | 01 |
| 418.         | Ministry of Irrigation and Power, New Delhi   | 05 |
| 419.         | Ministry of Micro, Small and Medium Enterprises, Government   | 01 |
|              | winistry of where, Smail and wedlam Emerphises, Government  |    |
|              | of India  |    |
| 420.         |   | 01 |
| 420.<br>421. | of India  | 01 |
|              | of India Ministry of Mines  |    |
| 421.         | of India  Ministry of Mines  Ministry of Mines, Government of India   | 01 |
| 421.         | of India  Ministry of Mines  Ministry of Mines, Government of India  Ministry of Minority Affairs, Government of India and Indian                                     | 01 |
| 421.<br>422. | of India  Ministry of Mines  Ministry of Mines, Government of India  Ministry of Minority Affairs, Government of India and Indian  Council of Social Science Research | 01 |

|      | India   |    |
|------|---|----|
| 426. | Ministry of Power, Development of Hydro Sector                  | 01 |
| 427. | Ministry of Power, Government of India                          | 04 |
| 428. | Ministry of Railways (Railway Board)                            | 01 |
| 429. | Ministry of Railways, Government of India, DFCC of India Ltd.   | 01 |
| 430. | Ministry of RISME, Government of India                          | 01 |
| 431. | Ministry of Road, Transport and Highways                        | 01 |
| 432. | Ministry of Rural Development, Government of India              | 01 |
| 433. | Ministry of Statistics and Program Implementation, National     | 01 |
|      | Sample Survey office, Government of India                       |    |
| 434. | Ministry of Statistics and Programme, Implementation            | 02 |
|      | Infrastructure and Project Monitoring Division                  |    |
| 435. | Ministry of Tourism, Government Of India                        | 01 |
| 436. | Ministry of Tribal Affairs, Government of India                 | 04 |
| 437. | Ministry of Urban Development, Government of India              | 01 |
| 438. | Ministry of Water Resources                                     | 06 |
| 439. | Ministry of Water Resources, Central Ground Water Board North   | 02 |
|      | Central Region, Government of India                             |    |
| 440. | Ministry of Water Resources, Government of India                | 09 |
| 441. | Ministry of Water Resources, Review of Ganga Flood Control      | 01 |
|      | Commission  |    |
| 442. | Ministry of Water Resources, River Development and Ganga        | 07 |
|      | Rejuvenation, Government of India                               |    |
| 443. | Mission for Integrated Development of Horticulture (MIDH),      | 01 |
|      | Department of Agriculture and Cooperation (DAC)                 |    |
| 444. | Murdoch University  | 01 |
| 445. | NAIP Project Inception Workshop, IIM, Ahmedabad                 | 01 |
| 446. | Narmada Water Resources, Water Supply and Kalpsar               | 01 |
|      | Department  |    |
| 447. | National Bank for Agriculture and Rural Development             | 01 |
| 448. | National Bureau of Plant Genetic Resources                      | 01 |
| 449. | National Capital Region Planning Board                          | 02 |
| 450. | National Centre for Medium Range Weather Forecasting Earth      | 01 |
|      | System Science Organisation, Ministry of Earth Sciences, Noida, |    |
|      | India   |    |
| 451. | National Commission for Women                                   | 01 |
| 452. | National Council of Applied Economic Research                   | 01 |
| 453. | National Disaster Management Authority Government of India      | 01 |

| 454. | National Environmental Engineering Research Institute, Nagpur     | 01 |
|------|---|----|
| 455. | National Fishworkers forum Valiathura, Thiruvananthapuram,        | 01 |
|      | India   |    |
| 456. | National Ganga River Basin Authority                              | 24 |
| 457. | National Ganga River Basin Authority, Ministry of Environment     | 01 |
|      | and Forests, Government of india                                  |    |
| 458. | National Information Centre                                       | 02 |
| 459. | National Institute of Disaster Management                         | 05 |
| 460. | National Institute of Disaster Management (NIDM), Ministry of     | 02 |
|      | Home Affairs, Government of India                                 |    |
| 461. | National Institute of Disaster Management, Delhi                  | 03 |
| 462. | National Institute of Hydrology                                   | 12 |
| 463. | National Institute of Hydrology, Central Wter Commission,         | 01 |
|      | Central Ground Water Board  |    |
| 464. | National Institute of Hydrology, Roorkee                          | 14 |
| 465. | National Institute of Hydrology, Roorkee, India Central Pollution | 01 |
|      | Control Board   |    |
| 466. | National Marine Fisheries Service                                 | 01 |
| 467. | National Research Centre on Coldwater Fisheries, Bhimtal          | 01 |
| 468. | National River Conservation Directorate, Ministry of              | 03 |
|      | Environment and Forests, Government of India                      |    |
| 469. | National University of Singapore, Singapore Duke University,      | 01 |
|      | Durham, USA and University of North Carolina at Chapel Hill       |    |
|      | and Manchester Business School, Manchester, UK                    |    |
| 470. | National University of Singapore, Singapore, Duke University,     | 01 |
|      | USA   |    |
| 471. | National Water Development Agency                                 | 07 |
| 472. | National Water Development Agency Ministry of Water               | 03 |
|      | Resources, River Development and Ganga Rejuvenation,              |    |
|      | Government of India   |    |
| 473. | Natural Environmental and Health Association                      | 01 |
| 474. | Natural Resources and Environment at the University of            | 01 |
|      | Michigan, United States   |    |
| 475. | Navdanya / Research Foundation for Science, Technology and        | 01 |
|      | Ecology, New Delhi  |    |
| 476. | NCR Planning Board, Asian Development Bank                        | 01 |
| 477. | Niti Aayog, Government of India                                   | 01 |
| 478. | NTPC Limited for the Asian Development Bank                       | 01 |

| 479. | Observer Research Foundation   | 01 |
|------|--|----|
| 480. | Overseas Min-Tech Consultants  | 01 |
| 481. | Patna University   | 01 |
| 482. | Planning Commission, Government of India, New Delhi                        | 02 |
| 483. | Planning Commission, Program Evaluation Organisation, Government of India  | 01 |
| 484. | Planning Cum Finance Department Finance Division Government                | 01 |
| 404. | of Jharkhand   | O1 |
| 485. | Planning Department, Government of NCT of Delhi                            | 01 |
| 486. | Planning-Cum-Finance Department, Finance Division, Government of Jharkhand | 01 |
| 487. | PMG, NGRBA   | 01 |
| 488. | PPP and Infrastructure Division, Planning Commission,                      | 01 |
|      | Government of India  |    |
| 489. | Program Evaluation Organisation, Planning Commission,                      | 03 |
|      | Government of India  |    |
| 490. | Project Activity Core Team   | 01 |
| 491. | Public Health Engineering Department, Government of Bihar                  | 01 |
| 492. | Punjab State Council for Science and Technology, Chandigarh                | 01 |
| 493. | Rabela Traders and Finance (P) Ltd and Creative Enviro Services,           | 01 |
|      | Bhopal   |    |
| 494. | Rajasthan Rural Livelihood Project, Rural Development and                  | 01 |
|      | Panchayati Raj Department, Government of Rajasthan                         |    |
| 495. | Rajiv Gandhi National Drinkingwater Mission                                | 01 |
| 496. | Ralph M. Parsons Laboratory, CEE, MIT, Cambridge, MA, USA                  | 01 |
| 497. | Ramganga River Project, Uttar Pradesh                                      | 29 |
| 498. | Research and Technology Development Centre, Sharda                         | 01 |
|      | University, Greater Noida, India   |    |
| 499. | Research Foundation for Science, Technology and Ecology, New               | 01 |
|      | Delhi  |    |
| 500. | Resource Management Associates (Pvt) Ltd., Charles Terrace,                | 01 |
|      | Colombo, Sri Lanka   |    |
| 501. | River Pollution Unit, Centre for Science and Environment, New              | 01 |
|      | Delhi  |    |
| 502. | Roads for Water  | 01 |
| 503. | Rural Centre for Human Interests   | 01 |
| 504. | Samaj Pragati Sahayog Village Jatashankar, Tehsil Bagli, District          | 01 |
|      | Dewas, Madhya Pradesh  |    |

| 505. | SAMARTHAN - Centre for Development Support                    | 01 |
|------|---|----|
| 506. | Sanford School of Public Policy, Duke University, Durham, USA | 01 |
| 507. | Sanghi Power  | 01 |
| 508. | School of Biology and Environmental Science                   | 01 |
| 509. | School of Good Governance and Policy Analysis                 |    |
| 510. | Science and Engineering Research Board, Department of Science | 01 |
|      | and Technology, New Delhi                                     |    |
| 511. | Sen and Lall Consultants Pvt. Ltd.                            | 01 |
| 512. | Socio-Economic Research Division, Planning Commission, New    | 01 |
|      | Delhi   |    |
| 513. | South Asia Network on Dams, Rivers and People, New Delhi      | 01 |
| 514. | South Asian Network on Dams, Rivers and People                | 07 |
| 515. | South Asian Water Studies                                     | 01 |
| 516. | SPML Engineering Life   |    |
| 517. | Standing Committee on Energy                                  |    |
| 518. | State Planning Commission, Madhya Pradesh                     | 01 |
| 519. | State Project Management Unit (SPMU) West Bengal              | 01 |
| 520. | State Water and Sanitation Mission, Uttar Pradesh             | 01 |
| 521. | State Water Resources Agency, Government of Uttar Pradesh,    | 01 |
|      | WALMI Bhawan, Lucknow   |    |
| 522. | State Water Resources Agency, UP Water Sector Restructuring   | 02 |
|      | Project, Irrigation Department, Lucknow, India                |    |
| 523. | Steering Group on Water Sector, Planning Commission           | 01 |
| 524. | Sveinung Sagrov (SINTEF)                                      | 01 |
| 525. | Swajal, Uttarakhand   | 01 |
| 526. | Tehri Hydro Development Corporation                           | 01 |
| 527. | TERI University   | 01 |
| 528. | The Abdus Salam International Centre for Theoretical Physics  | 01 |
| 529. | The Asia Foundation   | 01 |
| 530. | The Central Pollution Control Board                           | 01 |
| 531. | The Energy and Resources Institute                            | 01 |
| 532. | The Food and Agriculture Organization of the United Nations   | 01 |
| 533. | The Indian National Trust for Art and Culture Heritage New    | 01 |
|      | Delhi   |    |
| 534. | The International Commission on Irrigation and Drainage       | 01 |
| 535. | The International Hydrological Programme (IHP) of UNESCO.     | 01 |
| 536. | The International Organization of Supreme Audit Institution   | 01 |

|                | (INTOSAI)   |    |
|----------------|---|----|
| 537.           | The Israel Export and International Cooperation Institute       | 01 |
| 538.           | The Louis Berger Group inc. in association With Indus           | 01 |
|                | Associated Consultants (Pvt.) Ltd.                              |    |
| 539.           | The Ministry of Environment and Forests, Government of India    | 02 |
| 540.           | The Ministry of Irrigation and Power                            | 01 |
| 541.           | The Ministry of Water Resources, Central Water Commission       | 01 |
| 542.           | The National Academy of Sciences, India (NASI)                  | 01 |
| 543.           | The National Capital Regional Planning Board for the Asian      | 01 |
|                | Development Bank  |    |
| 544.           | The National Consortium on Nrega                                | 01 |
| 545.           | The Planning Commission, Government of India                    | 01 |
| 546.           | The Surveyor General of India                                   |    |
| 547.           | The Technical Press Ltd., Cloucester Road Kings Hill, Survey,   | 01 |
|                | London  |    |
| 548.           | The World Bank  | 04 |
| 549.           | The World Bank, Uttar Pradesh Irrigation Department, WAPCOS     | 01 |
| - <del>-</del> | Ltd.  |    |
| 550.           | Thermal Project Monitoring Division, Central Electricity        | 02 |
|                | Authority, New Delhi  |    |
| 551.           | Uttar Pradesh Miscellaneous Publications                        | 01 |
| 552.           | United State Geological Survey                                  | 01 |
| 553.           | Ministry of Railways  | 01 |
| 554.           | United Nations Development Program                              | 01 |
| 555.           | United Nations Disaster Management Team                         | 01 |
| 556.           | United Nations Educational Scientific and Cultural Organization | 03 |
| 557.           | United Nations Environment Programme, Nairobi, Kenya            | 02 |
| 558.           | University College of Science, Mohan Lal Sukhadia University,   | 01 |
|                | Udaipur (Rajasthan)   |    |
| 559.           | University of Hawaii, Manoa, USA                                | 01 |
| 560.           | Uttar Pradesh Water Sector Restructuring Project Irrigation     | 01 |
|                | Department, Lucknow, India                                      |    |
| 561.           | Urban Administration and Development Department,                | 01 |
|                | Government of Madhya Pradesh                                    |    |
| 562.           | Urban Development and Housing Department, Government of         | 01 |
|                | Bihar   |    |
| 7.60           | Uttar Pradesh Electricity Regulatory Commission, Lucknow        | 01 |
| 563.           | Ottal Tradesh Electricity Regulatory Commission, Eucknow        | 01 |

| 565. | Uttar Pradesh Pollution Control Board, Sonbhadra               | 01 |
|------|--|----|
| 566. | Uttar Pradesh Rajya Vidyut Utpadan Nigam Ltd                   | 01 |
| 567. | Uttrakhand Jal Vidyut Nigam Limited                            | 01 |
| 568. | Uttar Pradesh Irrigation Department                            | 01 |
| 569. | Voyants Solutions Pvt. Ltd, Gurgaon, India                     | 01 |
| 570. | Wadia Institute of Himalayan Geology, Dehradun, India          | 06 |
| 571. | WAPCOS Limited, Government of India                            | 02 |
| 572. | WAPCOS, Tahal Group and INRM Consultants Pvt Ltd               | 01 |
| 573. | Water and Development Publications - Helsinki University of    | 01 |
|      | Technology (Espoo, Finland )                                   |    |
| 574. | Water and Development Research Group, Helsinki University of   | 01 |
|      | Technology, ESPOO, Finland                                     |    |
| 575. | Water and Land Management Institute, New Delhi,                | 02 |
| 576. | Water for Welfare Secretariat, Indian Institute of Technology, | 01 |
|      | Roorkee  |    |
| 577. | Water Resource Information System of India                     | 03 |
| 578. | Water Resources Department, Government of Jharkhand, Ranchi    | 01 |
| 579. | Water Resources Department, Government of Bihar                | 08 |
| 580. | Water Resources Department, Government of Rajasthan            | 03 |
| 581. | Water Resources Department, Madhya Pradesh                     | 01 |
| 582. | Water Resources Group  | 01 |
| 583. | Water Resources Group, National Remote Sensing Centre,         | 01 |
|      | Government of India, Hyderabad                                 |    |
| 584. | Water Resources Information System Directorate, Central Water  | 01 |
|      | Commission   |    |
| 585. | Water Resources Rajasthan, Jaipur                              | 01 |
| 586. | WATERAID, India  | 01 |
| 587. | West Bengal Disaster Management Department                     | 01 |
| 588. | West Bengal Pollution Control Board                            | 02 |
| 589. | West Bengal State Council of Science and Technology            | 01 |
| 590. | West Bengal Tourism Development Corporation Ltd                | 01 |
| 591. | WHO India  | 01 |
| 592. | Wildlife Institute of India                                    | 03 |
| 593. | Wildlife Trust of India  | 01 |
| 594. | WMO and UNEP   | 01 |
| 595. | World Commission on Dams                                       | 01 |
| 596. | World Fish Center, Penang, Malaysia                            | 02 |

| 597. | World Meteorological Organization | 02  |
|------|-----------------------------------|-----|
| 598. | World Wide Fund for Nature        | 10  |
| 599. | Yamuna Hydroelectric Scheme       | 202 |
| 600. | YES Bank Ltd.                     | 01  |
| 601. | Zoological Survey of India        | 03  |

## Details of Statistical Handbook of Districts in Ganga Basin

| S.No | Organization  | No. of      |
|------|---|-------------|
|      |   | Statistical |
|      |   | Handbooks   |
| 1.   | Bureau of Applied Economics and Statistics, Government of West  | 03          |
|      | Bengal  |             |
| 2.   | Department of Economic and Statistical Analysis, Haryana        | 03          |
| 3.   | Directorate of Economics and Statistics Department of Planning  | 02          |
|      | and Development Bihar, Patna                                    |             |
| 4.   | Directorate of Economics and Statistics, Government of National | 01          |
|      | Capital Territory of Delhi                                      |             |