HYDRAULICS, WATER RESOURCES, COASTAL AND ENVIRONMIENTAL ENGINEERING



Editors Dr. H. L. Tiwari, Dr. S. Suresh, Er. R. K. Jaiswal



Maulana Azad National Institute of Technology Bhopal 462 051, Madhya Pradesh, India

HYDRAULICS, WATER RESOURCES, COASTAL AND ENVIRONMENTAL ENGINEERING

Editors

Dr. H. L. Tiwari Dr. S. Suresh Er. R. K. Jaiswal



Maulana Azad National Institute of Technology Bhopal (M. P) India- 462003

First Impression : 2014

© Maulana Azad National Institute of Technology Bhopal

All rights reserved. No part of this publication may be reproduced, stored in a retrieval system, or transmitted in any form or by any means, electronic, mechanical, photocopying, recording or otherwise, without the prior permission of the Editors.

All export rights for this book vest exclusively with MANIT Bhopal. Unauthorised export is a violation of copyright law and is subject to legal action.

ISBN: 978-93 -84935-04-7

DISCLAIMER

The authors are solely responsible for the contents of the papers compiled in this volume. The publishers or editors do not take any responsibility for the same in any manner. Errors, if any, are purely unintentional and readers are requested to communicate such errors to the editors or publishers to avoid discrepancies in future

Published by:

Excellent Publishing House Kishangarh, Vasant Kunj, New Delhi – 110070 Tel : 9910948516, 9958167102 E – mail : <u>exlpubservices@gmail.com</u> Website : www.excellent-publshing.com

Typeset by:

Excellent Publishing Services Kishangarh, Vasant Kunj, New Delhi – 110070 Tel : 9910948516, 9958167102 E – mail : expubservices@gmail.com Website : www.excellent-publshing.com

Preface

In the process of development, quality and quantity of the resources are generally depleted day by day unless they are replenished by natural or artificial process. Water resource which is an important resource to sustain the life on earth is under tremendous pressure all over the world due to climate change, population growth and socioeconomic development. Hence effective management of water resources with use of latest available technologies and scientific research have become very crucial for water resources planners and engineers. Aiming with this HYDRO 2104 INTERNATIONAL CONFERENCE on Hydraulics, Water Resources, Coastal and Environmental Engineering jointly organized by MANIT Bhopal and ISH in association with NIH Roorkee, IIT Bombay, VNIT Nagpur, SVNIT Surat, People's University Bhopal during December 18-20,2014. HYDRO conference is organized every year by ISH in association with Institutions/organizations.

We have received overwhelming response from researchers, academicians, scholars, water resource managers across the globe and received two hundred ninety papers for the conference. One hundred twenty papers have selected for the publication of the book. This book contains one hundred twenty chapters covering in twenty five themes which includes Advance in Fluid Mechanics, Application of Geospatial Techniques, Costal, Harbour and Ocean Engineering, Computational Fluid Dynamics, Decision Support System, Drought Assessment and Mitigation, Effect of Climate Change on Water Resources, Environmental Hydraulics, Environmental Impact Assessment, Flood Forecasting and Protection Measures, Fluvial Hydraulics, Ground Water Modelling and Management, Hydel Energy, Hydrological Modelling and forecasting, Hydraulics of Spillway and Energy Dissipaters, Hydraulic Structures, Integrated Watershed Management, Rehabilitation of Dam, Reservoir Operation and Irrigation Management, Reservoir Sedimentation, Risk Reliability Analysis and Design, Soft Computing Techniques, Water and Wastewater Management, Water Quality Assessment and Modelling, Water Resource and Hydrology.

We wish to take this opportunity to express my sincere appreciation to all contributors, who have helped on bringing out this for dissemination of knowledge to the society, organisations, planners, researchers and managers. We are thankful to the Dr. Appukuttan K. K., Director, MANIT Bhopal for his constant encouragement and guidance to bring out this book. We place our sincere gratitude to efforts of ISH office bearers who have helped to complete the book. We are grateful to Dr. A. K. Sharma, Prof. and Head, Civil Engineering Deptt., MANIT for constant support and help to publish this book. We are grateful to all the authors who contributed for this book. We are also thankful to all those who have helped directly or indirectly in this regard.

With warm regards Dr. H. L. Tiwari Dr. S. Suresh Er. R. K. Jaiswal

Contents

	Preface	i
Chapter 1.	Numerical Analysis of Centrifugal Pump Performance with Varrying Number of Blades V. K.Gahlot, H. L. Tiwari , Tarun Kumar Sharma	1
Chapter 2.	Surge Protection Design for Water Conveyance System for the Case of Power Failure To Pumps in Lift Irrigation Scheme Using SAP2 Ruben Nerella, E.Venkata Rathnam, P. Raghuveer Rao	8
Chapter 3.	Hydrodynamic Studies on Liquid - Liquid Two Phase Flow Through A Horizontal Pipe R.B. Katiyar, Shashank Tiwari, Piyush Pratap Singh, Sanjay Singh, Shakti Nath Das, S. Suresh	21
Chapter 4.	Flood forecasting Using Soft Computing: A Case Study A. K. Lohani, A. K. Kar, R. K. Jaiswal, R. D. Singh	28
Chapter 5.	Flood Plain Mapping of Shivnath River By Using Gis and HEC RAS Sanjeev Kumar Bhraria, Ishtiyaq Ahmad , M. K. Verma	42
Chapter 6.	Accessing Carrying Capacity of River Reach Using HEC RAS D. J. Mehta, S. M. Yadav, S. I. Waikhom	52
Chapter 7.	Flood Disasters, River Training & Flood Control Measures in River Ganga and Its Two Tributaries S.K. Mazumder	61
Chapter 8.	Comparative Evaluation of VPMM and Mike 11 Models for Estimating Ungauged River Floods <i>Ratnakar Swain , Bhabagrahi Sahoo</i>	70
Chapter 9.	Experimental and Numerical Studies on Aggradation for Alluvial Stream Bed B. R. Andharia, P. L. Patel, V. L. Manekar , P. D. Porey	83
Chapter 10.	Boundary Shear Stress Distribution Along the Converging Floodplain of A Non Prismatic Compound Channel Flow B. Naik, Kishanjit K. Khatua,Shiba Shankar Satapathy	96
Chapter 11.	Morphological Changes of River Kosi From Chatra to Nirmali Sanjay A. Burele, Nayan Sharma, Z. Ahmad, I. D. Gupta	109
Chapter 12.	Characterization of Turbulence in Mobile Boundary Channels <i>Dhvani Y. Patwa, P. L. Patel , P. V. Timbadiya</i>	124
Chapter 13.	Study of Flow Characteristics for Parshall Flume Jalam Singh, S. K. Mittal, H. L.Tiwari	139

Chapter 14.	Study of Sediment Concentration Distribution in Vortex Settling Basin Considering Three Dimensional Flow <i>Mujib Ahmad Ansari , Mohd Athar</i>			
Chapter 15.	Morpho Hydrodynamic Modelling of Kosi River V. Parmar, R. Khosa, R. Maheswaran	162		
Chapter 16.	Turbulence Characteristics Over A Fluvial Channel Bed Sudhanshu Dixit, P. L. Patel			
Chapter 17.	Flow Characteristics in A Vegetated Open Channel S. K. Debbarm, S. K. Biswal	185		
Chapter 18.	Experimental Study on incipient Motion of Cohesive Sediment Mixture Umesh K. Singh, Z. Ahmad, Ashish Kumar	196		
Chapter 19.	Scour and Deposition Around Submersible Hydraulic Structures, Case Studies <i>M. Athar, M Aamir</i>	205		
Chapter 20.	Flow Resistance in Alluvial Channel Shri Ram	217		
Chapter 21.	Explicit Equation for Sediment Settling Velocity Manish Kumar, Shri Ram	226		
Chapter 22.	Evaluation of Existing Equations for Maximum Scour Depth Near Spur Dikes <i>Manish Pandey, Z. Ahmad, P. K. Sharma</i>	236		
Chapter 23.	Assessment of Groundwater Level in Southwest Punjab, India Gopal Krishan, M.S.Rao, A. K. Lohani, C.P. Kumar, K.S. Takshi, N.K. Tuli, R. S. Loyal, G. S. Gill	248		
Chapter 24.	Capture Zone Delineation of An Unconfined Well Field Using Analytic Element Method and Reverse Particle Tracking Technique <i>Partha Majumder, T. I. Eldho</i>	255		
Chapter 25.	Estimation of Groundwater Recharge Due To Monsoon Rains in Parts of Narsinghpur (M.P.), India Using Isotopic Technique S. K. Verma	265		
Chapter 26.	Experimental Investigation of Solute Transport Through Fractured Porous Rock <i>P. K. Sharma, Suman Pran Sonowal</i>	274		
Chapter 27.	Groundwater Storage Analysis in Changing Land Use / Land Cover for Four Districts of Upper Ganga Canal Command (1972 2011) Nitin Mishra, Deepak Khare, S. Kumar, Rituraj Shukla	283		

Chapter 28.	Chapter 28. Groundwater Flow Simulation in Confined Aquifers Using Meshfree Radial Point Collocation Method (RPCM) L. Guneshwor S., T. I. Eldho, A. Vinod Kumar					
Chapter 29.	A Review on the Design Efficient Blade of Hydrokinetic Turbines Dinesh Kumar, Shibayan Sarkar					
Chapter 30.	Model Studies on Oscillating Water Column Based Simple Wave Energy Buoy Jincy Rose, M. A, B.V. Mudgal, Prasad Dudhgaonkar					
Chapter 31.	Multiscale Analysis of Winter Temperature Datasets From Southern India Using the Hilbert Huang Transform S. Adarsh, M. Janga Reddy					
Chapter 32.	On Utility of CFS forecasts for Long Lead Time Stream Flow forecasting in Mahanadi Basin Alok Pandey, V. V. Srinivas, Ravi S. Nanjundiah	337				
Chapter 33.	Use of Artificial intelligence for Sediment Rating and Gauge Discharge Curve Sanjay A. Burele, Nayan Sharma, Z. Ahmad, I. D. Gupta					
Chapter 34.	Event Based Stream Flow Estimation and Validation Using Semi Distributed Hydrological Model in Netravati River Basin, Karnataka State, India <i>B. P. Ganasri, Neeraj Rajasekar, Tasneem Ashraf, Suruchi Sah, Raju A., Dwarakish G. S.,</i>	362				
Chapter 35.	Assessing Swat for Discharge and Sediment Yield Estimation From Satluj Basin in Indian Himalayas J. Tyagi, Sanjay K. Jain	373				
Chapter 36.	Effect of Presence of Cohesive Wash Load on Flow Resistance Nitin K. Samaiya, N. K. Khullar	388				
Chapter 37.	Rain fall Runoff Model Development Under Regulated River Flow Condition R.V. Galkate, R. K. Jasiwal, T. Thomas, T. R. Nayak	399				
Chapter 38.	Calibration and Validation of Hydrologic Model for Yerli Sub Catchment (Maharashtra, india) V. D. Loliyana, P. L. Patel	413				
Chapter 39.	Numerical Flow Simulation Through a Breastwall Spillway – An Application of CFD Software "Flow 3D" Kulhare, A. Gadge, P.P. Bhajantri, M. R. Bhosekar V.V.	430				
Chapter 40.	Experimental investigations for Hydraulic Design of Kotlibhel Dam Spillway Stage 1A, uttarakhand A case study <i>Sangeeta Patnaik, B.S. Sunderlal, B.M. Simpiger, Vaishali Gadhe, V.V. Bhosekar</i>					
Chapter 41.Simulation of Simple Cylindrical Flume in Trapezoidal Channel Avinash M.Badar, Valsson Varghese, Aniruddha D. Ghare						

Chapter 42. Effect of Clear Spacing and Width (Flatness) of Rack on Discharge Characteristics of Trench Weir S. Kumar, Z. Ahmad							
Chapter 43.	hapter 43.An Approach To Analyze the Flow Characteristics of Sharp – Crested W – Planform Weirs K. K.Gupta, S. Kumar, Z. Ahmad						
Chapter 44.	Gaps and Scope of Turbulence Study Near Piano Key Weir (PKW) Harinarayan Tiwari, Nayan Sharma						
Chapter 45.	Stilling Basin Models with Square intermediate Sill H.L.Tiwari, A. Goel, V. K. Gehlot, S.Tiwari	493					
Chapter 46.	Analytical Approach for the Critical Submergence for Horizontal intakes in Open Channel Flows M. Hashid, A. Hussain, Z. Ahmad	502					
Chapter 47.	Experimental investigation of Levee Breach Due To Overtopping Shikha Chourasiy, P. K. Mohapatra, S. Tripathi	512					
Chapter 48.	Hydraulics Performance of A Trench Weir Under Supercritical Approach Flow <i>S. Bhave, V. Verma</i> , <i>Z. Ahmad</i>	522					
Chapter 49.	The Effect of Parthenium Hysterophorus Weed on Basin Hydrology <i>Soham Adla, Shivam Tripathi</i>	531					
Chapter 50.	Flow Runoff and Sediment Yield Modeling of An Agricultural Hilly Watershed Using WEPP Model Saroj Das, Laxmi Narayan Sethi, R. K. Singh	542					
Chapter 51.	Stability Assessment of Chang Dam After Rehabilitation <i>R. Singh, D. Roy</i>	552					
Chapter 52.	Rehabilitation and Improvement of Sher Tank Project Vishnu Arya	557					
Chapter 53.	Optimal Reservoir Operation Policy in Fuzzy Environment <i>Balve P. N., Patel J. N.,</i>	561					
Chapter 54.	Water Balance Assessment of Krishna River Basin Through System Simulation N.S.R. Krishna Reddy, S.K. Jain						
Chapter 55.	Performance Evaluation of A Multi Purpose Reservoir Using Simulation Models for Different Scenarios <i>Priyank J. Sharma</i> , <i>P. L. Patel</i> , <i>V. Jothiprakash</i>	581					

Chapter 56. Development of Agro Climatic Gram Yield Model for Surat District of Gujarat State P.G. Zore, N. N. Bharadiya, V. L. Manekar						
Chapter 57.	Stochastic Dynamic Programming Model with A Fuzzy State Variable for Reservoir Operation <i>Sangeeta Kumari</i>	604				
Chapter 58.	Fuzzy Logic Based Modelling of Reservoir Operation: A Case Study of Ukai Dam, Tapi Basin, India <i>Utkarsh Nigam, S. M. Yadav</i>					
Chapter 59.	Vulnerability Assessment of Karnataka Coast A. Vittal Hegde, B. J. Akshaya	622				
Chapter 60	Estimation of Runoff Potential Using Scs Cn Method with Remote Sensing and GIS Ishtiyaq Ahmad1, Vivek Verma, M. K. Verma	637				
Chapter 61.	Sugarcane Crop Mapping of Sangli District Maharashtra Using Remote Sensing and GIS Technique Prakash Bhamare, Ravindra Shrigiriwar, Deepak kumar Meshram, Sanjay Pande, Anita Mor	646 _{kar}				
Chapter 62.	Evaluation of Remote Sensing Based Newly Developed Rain Detection index Over Indian Region <i>Shruti Upadhyaya , RAAJ Ramsankaran</i>	653				
Chapter 63.	Hydrological Modelling of Upper and Middle Narmada River Basin, India Using geospatial tools A.Gupta, P.K. Thakur, B. R. Nikam, A. Chouksey	663				
Chapter 64.	Comparison of Sediment Deposition/Erosion in Lower Siang Reservoir Using Selected Transport Function in HEC RAS <i>Kaoustubh Tiwari , S.M Yadav, Neena Isaac, P. D. Porey</i>	676				
Chapter 65.	Sediment Trap Efficiency of Porcupine Systems for Riverbank Protection Mohd. Aamir, Nayan Sharma	688				
Chapter 66.	Contrast in Sediment Yield Patterns of Subcatchments of Upper Tapi Basin <i>Prabhat Chandra, P. L. Patel , P. D. Porey</i>	699				
Chapter 67.	Assessment of Revised Capacity in A Reservoir of Chhattisgarh State of India Using Digital Image Processing Technique of Remote Sensing Data <i>S. K. Awadhiya, D. K. Sonkusale, R. K. Jaiswal, R. V. Galkate</i>					
Chapter 68.	Reliability Analysis of Spillway Against Scour Mohammad Muzzammil, Javed Alam	723				

Chapter 69.	ter 69. Agricultural Risk Analysis for Mahanadi Basin Underclimate Change Scenarios S.S. Satpute, Raaj Ramsankaran, D. Raje , T. I. Eldho					
Chapter 70.	Wave Prediction at Karwar Using Neural Networks and Particle Swarm Optimization Deepthi. I. Gopinath, P. Sriram Kumar, G. S. Dwarakish					
Chapter 71.	Neural Network Assessment for Scour Depth Around Bridge Piers Arun Goel					
Chapter 72.	The ANN Based Scour Pridiction At Bridge Pier in Clayey Sand Javed Alamand, Mohd. Muzzammil	768				
Chapter 73.	Support Vector Machines for Predicting Sequent Depth Ratio Rishabh Bansal, Sudeep, Mahesh Pal	777				
Chapter 74.	Neuro Fuzzy Assessments for Sediment Removal Efficiency of Vortex Settling Basins <i>Mujib Ahmad Ansari</i>	787				
Chapter 75.	Performance of Different Daubechies Wavelets in Wave forecasting <i>P. R. Dixit, S. N. Londhe</i>	800				
Chapter 76.	Water Use Prioritization Using Fuzzy – C – Means (FCM) Clustering Subash P. Rai, Nayan Sharma , A. K. Lohani	810				
Chapter 77.	River Sedimentation Prediction Using Wavelet ANN and LS SVM <i>Raj Mohan Singh, Shilpi</i>	820				
Chapter 78.	Estimation of Runoff and Flood Risk in the Narmada River Basin Using Hydrological Time Series Data Mining <i>Satanand Mishra, H. L. Tiwari, J. P. Shukla, Rakesh Purvia</i>	829				
Chapter 79.	Rejuvenation of River Ganga: Technical and Societal Issues C. S. P. Ojha, Himanshu Arora, Pragya Ojha, Anoop Kr. Shukla	841				
Chapter 80.	Exigency of Managing Coal Mining in Meghalaya for Sustainability of Water Resources in the Area Anu Radha Bhatia, Sangita. P. Bhattacharjee, Vekhosa Kezo	857				
Chapter 81.	Development of An indigenous Effluent Treatment System for Chemical Processing of Textiles in Cottage Sector <i>Prabir Kumar Choudhuri</i>	868				
Chapter 82.	Microbial Approaches for Treatment of Textile Dyes in Waste Water Viraj Krishna Mishra, Jyotirmay Dubey	875				
Chapter 83.	A Comparative Study on Water Quality Assessment of A River Using AHP and Promethee Techniques Ajit Pratap Singh, Parnika Shrivastava	880				

Chapter 84.	Spatial Uncertainty Modelling in Water Quality Networks Using Entropy <i>P.G. Jairaj, P. Athulya</i>					
Chapter 85.	Development of Optimization Model for Booster Chlorination Stations for Drinking Water Distribution System <i>Roopali V. Goyal</i> , <i>H. M. Patel</i>					
Chapter 86.	A Comparative Study of Arsenic Removal Techniques for Rural Areas S. Lata , S. R. Samadder					
Chapter 87.	Comparison of Surface Drainage Schemes in Different Parts of West Bengal G. N. Raju, Y. Abinay Kumar, Rajesh P. R., V. R. Desai	923				
Chapter 88.	Development of IDF Curve: A Study for Dholera Region of Gujarat, India Ankit P. Patel, P. V. Timbadiya and P. L. Patel	940				
Chapter 89.	Derivation and Analysis of Dimensionless Unit Hydrograph and S Curve for Cumulative Watershed Area <i>Brunda G. S. , Shivakumar J. Nyamathi</i>	950				
Chapter 90.	On Potential of Geomorphological Attributes in Regionalization of Watersheds S.R. Chavan, V.V. Srinivas	964				
Chapter 91.	Regionalization of Watersheds Using Dimensionality Reduction Technique <i>Ganvir, Kanishka, Raje Deepashree , Eldho T. I.</i>	975				
Chapter 92.	Land Use/Land Cover Mapping for Nandyal Taluk of Erdas – Kurnool District Using A Remote Sensing and GIS Application Thammineni Kapilesh, Gopu Sreenivasulu	985				
Chapter 93.	Fractal Analysis of Kosi, Gandak and Baghmati River V. Parmar, R. Khosa, R. Maheswaran	996				
Chapter 94.	Application of Gis for Estimation of Water Potential of A Basin Shobha Maliwal, Vivek Verma, M. K. Verma	1006				
Chapter 95.	Planning of Hydrological Data Monitoring Network for integrated Water Resources Management of Bina River Pilot Basin Surjeet Singh, N. C. Ghosh, R. K. Jasiwal, T. Thomas, T. R. Nayak, R.V. Galkate	1015				
Chapter 96.	Modernization of Kakrapar Right Bank Main Canal B. J. Batliwala , J. N. Patel, P. D.Porey	1030				
Chapter 97.	Investigation in Observational Rainfall Characterstics in Gangotri Glacier Basin Manohar Arora, Rakesh Kumar, R. D. Singh, Jatin Malhotra , Naresh Kumar	1037				

Chapter 98.Analysis of Maximum Hourly Rainfall fordesign of Storm Network of Surat City Gaurav Ninama , Pingul Jignesh, Gulshan Yadav, Rahul S. Yadav, S. M. Yadav						
Chapter 99.	9. Flow Duration Curves for Estimating Environmental Flows in Mahnadi River System, India Ramakar Jha, Somesh Jena					
Chapter 100.	Investigating Regional Trends for the KBK Region of Odisha, India P. K. Mishra, Sharad K. Jain, Sanjay K. Jain, M. K. Nema					
Chapter 101.	Sediment Gradation and Its Spacial Distribution in Harbour Basins <i>M. A. Mohamed Ansari</i>	1080				
Chapter 102.	Optimum Layout of Approach Channel To A Port R. K.Chaudhari, A. M.Vaidya, S. Kulkarni, M. D. Kudale	1091				
Chapter 103.	Simulation of Hydrodynamics and Siltation in A Typical Harbour in East Coast of India J. Sinha, Anil Bagwan, M. D. Kudale					
Chapter 104.	A Study on the Prerequisties and Methodologies of Creating Repeatable Signals for Wave Maker X.L. Li, S.Y. Zhuang	1107				
Chapter 105.	Experimental investigation on Performance of inclined Perforated Plate As Wave Absorbers <i>P. Krishnendu, R. Balaji</i>	1116				
Chapter 106.	Optimization of Layout for the Proposed Mega Container Terminal off Tekra, Kandla Port <i>Prabhat Chand, S.S. Chavan, M.D. Sawant , T. Nagendra</i>	1124				
Chapter 107.	Assessment of Wave Tranquility in the Proposed Harbour with Ro Ro Jetty K. H. Barve, L. R. Ranganath, M. Karthikeyan, M. D. Kudale	1136				
Chapter 108.	Numerical Model Studies for Hydrodynamic Aspects of A Multi Cargo Port L. R. Ranganath, B. Krishna, M. D. Kudale	1143				
Chapter 109.	Shoreline Change Analysis of Dakshina Kannada Coast Along West Coast of India Using Remotely Sensed Data Raju Aedla, Ganasri B P, Vijayalakshmi, Dwarakish G S, Jayappa K. S.	1153				
Chapter 110.	Sea Water intrusion in the Coastal Area of Navsari District and Its Control By Direct Surface Method Vijendra kumar, B. K. Samtani , S. M. Yadav	1165				

Converging Compound Channel A.Mohanta, K. C.Patral, K. K. Khatua 1206 Chapter 114. Verification of Effects of Turbulence Penentration on Valve Leakage in Nuclear Reactor Coolant System Rejesh Gupta, Sagar Paudel, Utkarsh Sharma, Amit Kumar. Singh 1217 Chapter 115. Numerical Modelling for Orifice Spillway Prajakta P. Gadge, C. V. Jothiprakash, V. V. Bhosekar 1217 Chapter 116. Decision Support System (DSS) for integrated Water Resources Management in Madhya Pradesh Sanjiv Das, R. V. Galkate, Sanjay Gupta, H. L. Tiwari 1220 Chapter 117. A New index for Agricultural Droughts Based on Crop Needs and Available Soil Moisture Meenu Ramadas, Rao S. Govindaraju 1243 Chapter 118. Study of Spatio Temporal Variation of Groundwater Drought in Bearma Basin Dinesh Kumar, T. Thomas, R. M. Singh 1256 Chapter 119. A Standardized Precipitation index Based Draught Analysis in Upper Seonath Sub Basin Using GIS. Preeti Rajput, VivekVerma, M. K. Verma 1260 Chapter 120. Effective Drought index Based Evaluation of Meteorological Drought Characterisits in Bundelkhand Region of Central India T. Thomas R. K. Jaiswal, R. V. Galkate, N. C. Ghosh 1278 Chapter 121. Groundwater Drought Scenario in Bundelkhand Region of Central India T. Thomas R. K. Jaiswal, R. V. Galkate, N. C. Ghosh 1292 Chapter 122. Selection of Step Change and Temporal Trend Detection Tests and Data Processing Approaches Ganesh. D. Kale (MISH), D. Nagesh Kumar (FISH) <	Chapter 111.	Integrated Flexible Marine Structures for Hybrid Green Energy Source Aswani U. Asha L. S. P.Duttagupta , T. I. Eldho	1176			
Converging Compound Channel A.Mohanta, K. C.Patral, K. K. Khatua 1200 Chapter 114. Verification of Effects of Turbulence Penentration on Valve Leakage in Nuclear Reactor Coolant System Rajesh Gupta, Sagar Paudel, Uitarsh Sharma, Amit Kumar Singh 1213 Chapter 115. Numerical Modelling for Orifice Spillway Prajakta P. Gadge, C. V. Jothiprakash, V. V. Bhosekar 1213 Chapter 116. Decision Support System (DSS) for integrated Water Resources Management in Madhya Pradesh Sanjiv Das, R. V. Galkate, Sanjay Gupta, H. L. Tiwari 1243 Chapter 117. A New index for Agricultural Droughts Based on Crop Needs and Available Soil Moisture Meenu Ramadas, Rao S. Govindaraju 1243 Chapter 118. Study of Spatio Temporal Variation of Groundwater Drought in Bearma Basin Dinesh Kumar, T. Thomas, R. M. Singh 1260 Chapter 119. A Standardized Precipitation index Based Draught Analysis in Upper Seonath Sub Basin Using GIS. Preeti Rajput, VivekVerma, M. K. Verma 1264 Chapter 120. Effective Drought index Based Evaluation of Meteorological Drought Characteristics in Bundelkhand Region of Central India T. Thomas R. K. Jaiswal, R. V. Galkate, N. C. Ghosh 1275 Chapter 121. Groundwater Drought Scenario in Bundelkhand Region of Central India T. Thomas R. K. Jaiswal, R. V. Galkate, N. C. Ghosh 1292 Chapter 122. Selection of Step Change and Temporal Trend Detection Tests and Data Processing Approaches Ganesh. D. Kale (MISH), D. Nagesh Kumar (FISH) <	Chapter 112.					
in Nuclear Reactor Coolant System Rajesh Gupta, Sagar Paudel, Utkarsh Sharma, Amit Kumar Singh 1217 Chapter 115. Numerical Modelling for Orifice Spillway Prajakta P. Gadge , C. V. Jothiprakash, V. V. Bhosekar 1217 Chapter 116. Decision Support System (DSS) for integrated Water Resources Management in Madhya Pradesh Sanjiv Das, R. V. Galkate, Sanjay Gupta , H. L. Tiwari 1220 Chapter 117. A New index for Agricultural Droughts Based on Crop Needs and Available Soil Moisture Meenu Ramadas, Rao S. Govindaraju 1243 Chapter 118. Study of Spatio Temporal Variation of Groundwater Drought in Bearma Basin Dinesh Kumar, T. Thomas, R. M. Singh 1254 Chapter 119. A Standardized Precipitation index Based Draught Analysis in Upper Seonath Sub Basin Using GIS. Preeti Rajput, VivekVerma, M. K. Verma 1266 Chapter 120. Effective Drought index Based Evaluation of Meteorological Drought Characteristics in Bundelkhand Region of Central India T. Thomas R. K. Jaiswal, R. V. Galkate, N. C. Ghosh 1278 Chapter 121. Groundwater Drought Scenario in Bundelkhand Region of Central India T. Thomas R. K. Jaiswal, R. V. Galkate, N. C. Ghosh 1292 Chapter 122. Selection of Step Change and Temporal Trend Detection Tests and Data Processing Approaches Ganesh D. Kale (MISH), D. Nagesh Kumar (FISH) 1306 Chapter 123. Neural Networks To Predict Sea Surface Temperature Kalpesh Pati, M. C. Deo, M. Ravichandran 1317 <t< td=""><td>Chapter 113.</td><td>Converging Compound Channel</td><td>1195</td></t<>	Chapter 113.	Converging Compound Channel	1195			
 Prajakta P. Gadge, C. V. Jothiprakash, V. V. Bhosekar Chapter 116. Decision Support System (DSS) for integrated Water Resources Management in Madhya Pradesh Sanjiv Das, R. V. Galkate, Sanjay Gupta, H. L. Tiwari Chapter 117. A New index for Agricultural Droughts Based on Crop Needs and Available Soil Moisture Meenu Ramadas, Rao S. Govindaraju Chapter 118. Study of Spatio Temporal Variation of Groundwater Drought in Bearma Basin Dinesh Kumar, T. Thomas, R. M. Singh Chapter 119. A Standardized Precipitation index Based Draught Analysis in Upper Seonath Sub Basin Using GIS. Preeti Rajput, VivekVerma, M. K. Verma Chapter 120. Effective Drought index Based Region of Central India T. Thomas, R. J. Galkate, N. C. Ghosh Chapter 121. Groundwater Drought Scenario in Bundelkhand Region of Central India A Case Study for Sonar Basin in Madhya Pradesh Vivek Kumar Bhatt, T. Thomas Chapter 122. Selection of Step Change and Temporal Trend Detection Tests and Data Processing Approaches Ganesh D. Kale (MISH), D. Nagesh Kumar (FISH) Chapter 123. Neural Networks To Predict Sea Surface Temperature Kalpesh Pati, M. C. Deo, M. Ravichandran Chapter 124. Analysis of Extreme Precipitation Events in Climate Change Perception 	Chapter 114.	in Nuclear Reactor Coolant System	1206			
Management in Midhya Pradesh Sanjiv Das, R. V. Galkate, Sanjay Gupta , H. L. Tiwari 1243 Chapter 117. A New index for Agricultural Droughts Based on Crop Needs and Available Soil Moisture Meenu Ramadas, Rao S. Govindaraju 1243 Chapter 118. Study of Spatio Temporal Variation of Groundwater Drought in Bearma Basin Dinesh Kumar, T. Thomas, R. M. Singh 1254 Chapter 119. A Standardized Precipitation index Based Draught Analysis in Upper Seonath Sub Basin Using GIS. Preeti Rajput, VivekVerma, M. K. Verma 1266 Chapter 120. Effective Drought index Based Evaluation of Meteorological Drought Characterisitcs in Bundelkhand Region of Central India T. Thomas R. K. Jaiswal, R. V. Galkate, N. C. Ghosh 1278 Chapter 121. Groundwater Drought Scenario in Bundelkhand Region of Central India A Case Study for Sonar Basin in Madhya Pradesh Vivek Kumar Bhatt, T. Thomas 1292 Chapter 122. Selection of Step Change and Temporal Trend Detection Tests and Data Processing Approaches Ganesh D. Kale (MISH), D. Nagesh Kumar (FISH) 1306 Chapter 123. Neural Networks To Predict Sea Surface Temperature Kalpesh Pati, M. C. Deo, M. Ravichandran 1317 Chapter 124. Analysis of Extreme Precipitation Events in Climate Change Perception 1327	Chapter 115.		1217			
Chapter 11. Available Soil Moisture Meenu Ramadas, Rao S. Govindaraju 1254 Chapter 118. Study of Spatio Temporal Variation of Groundwater Drought in Bearma Basin Dinesh Kumar, T. Thomas, R. M. Singh 1254 Chapter 119. A Standardized Precipitation index Based Draught Analysis in Upper Seonath Sub Basin Using GIS. Preeti Rajput, VivekVerma, M. K. Verma 1266 Chapter 120. Effective Drought index Based Evaluation of Meteorological Drought Characterisitcs in Bundelkhand Region of Central India T. Thomas R. K. Jaiswal, R. V. Galkate, N. C. Ghosh 1278 Chapter 121. Groundwater Drought Scenario in Bundelkhand Region of Central India A Case Study for Sonar Basin in Madhya Pradesh Vivek Kumar Bhatt, T. Thomas 1292 Chapter 122. Selection of Step Change and Temporal Trend Detection Tests and Data Processing Approaches Ganesh D. Kale (MISH), D. Nagesh Kumar (FISH) 1306 Chapter 123. Neural Networks To Predict Sea Surface Temperature Kalpesh Pati, M. C. Deo, M. Ravichandran 1317 Chapter 124. Analysis of Extreme Precipitation Events in Climate Change Perception 1327	Chapter 116.	Management in Madhya Pradesh	1226			
Bearma Basin Dinesh Kumar, T. Thomas, R. M. Singh Chapter 119. A Standardized Precipitation index Based Draught Analysis in Upper 1266 Seonath Sub Basin Using GIS. Preeti Rajput, VivekVerma, M. K. Verma 1276 Chapter 120. Effective Drought index Based Evaluation of Meteorological Drought 1278 Chapter 120. Effective Drought index Based Evaluation of Meteorological Drought 1278 Chapter 121. Groundwater Drought Scenario in Bundelkhand Region of Central India T. Thomas R. K. Jaiswal, R. V. Galkate, N. C. Ghosh 1292 Chapter 121. Groundwater Drought Scenario in Bundelkhand Region of Central India A Case Study for Sonar Basin in Madhya Pradesh Vivek Kumar Bhatt, T. Thomas 1292 Chapter 122. Selection of Step Change and Temporal Trend Detection Tests and Data Processing Approaches Ganesh D. Kale (MISH), D. Nagesh Kumar (FISH) 1317 Chapter 123. Neural Networks To Predict Sea Surface Temperature Kalpesh Pati, M. C. Deo, M. Ravichandran 1317 Chapter 124. Analysis of Extreme Precipitation Events in Climate Change Perception 1327	Chapter 117.	Available Soil Moisture	1243			
Seonath Sub Basin Using GIS. Preeti Rajput, VivekVerma, M. K. Verma Chapter 120. Effective Drought index Based Evaluation of Meteorological Drought Characterisitcs in Bundelkhand Region of Central India T. Thomas R. K. Jaiswal, R. V. Galkate, N. C. Ghosh 1278 Chapter 121. Groundwater Drought Scenario in Bundelkhand Region of Central India A Case Study for Sonar Basin in Madhya Pradesh Vivek Kumar Bhatt, T. Thomas 1292 Chapter 122. Selection of Step Change and Temporal Trend Detection Tests and Data Processing Approaches Ganesh D. Kale (MISH), D. Nagesh Kumar (FISH) 1300 Chapter 123. Neural Networks To Predict Sea Surface Temperature Kalpesh Pati, M. C. Deo, M. Ravichandran 1317 Chapter 124. Analysis of Extreme Precipitation Events in Climate Change Perception 1327	Chapter 118.	Bearma Basin	1254			
Characterisitcs in Bundelkhand Region of Central India T. Thomas R. K. Jaiswal, R. V. Galkate, N. C. Ghosh Chapter 121. Groundwater Drought Scenario in Bundelkhand Region of Central India 1292 A Case Study for Sonar Basin in Madhya Pradesh Vivek Kumar Bhatt, T. Thomas 1292 Chapter 122. Selection of Step Change and Temporal Trend Detection Tests and 1306 Data Processing Approaches Ganesh D. Kale (MISH), D. Nagesh Kumar (FISH) 1317 Chapter 123. Neural Networks To Predict Sea Surface Temperature 1317 Chapter 124. Analysis of Extreme Precipitation Events in Climate Change Perception 1327	Chapter 119.	Seonath Sub Basin Using GIS.	1266			
A Case Study for Sonar Basin in Madhya Pradesh Vivek Kumar Bhatt, T. Thomas Chapter 122. Selection of Step Change and Temporal Trend Detection Tests and 1306 Data Processing Approaches Ganesh D. Kale (MISH), D. Nagesh Kumar (FISH) 1317 Chapter 123. Neural Networks To Predict Sea Surface Temperature 1317 Chapter 124. Analysis of Extreme Precipitation Events in Climate Change Perception 1327	Chapter 120.	Characterisitcs in Bundelkhand Region of Central India	1278			
Data Processing Approaches Ganesh D. Kale (MISH), D. Nagesh Kumar (FISH) Chapter 123. Neural Networks To Predict Sea Surface Temperature Kalpesh Pati, M. C. Deo, M. Ravichandran 1317 Chapter 124. Analysis of Extreme Precipitation Events in Climate Change Perception 1327	Chapter 121.	A Case Study for Sonar Basin in Madhya Pradesh	1292			
Kalpesh Pati, M. C. Deo, M. RavichandranChapter 124.Analysis of Extreme Precipitation Events in Climate Change Perception1327	Chapter 122.	Data Processing Approaches	1306			
	Chapter 123.		1317			
	Chapter 124.		1327			

Chapter 125.	Comparative Study of Climate Change Crop Yield Models for Surat District, Gujarat <i>P.G. Zore, N. N. Bharadiya, V. L. Manekar</i>	1340
Chapter 126.	Climate Change Impact on Nagpur's Water Supply Shravan kumar, S. Masalvad, A.D.Vasudeo	1350
Chapter 127.	Optimal Water Allocation for Wheat Production Under Climate Change Using Cropwat Model <i>Nivedita Singh, K. K. Singh</i>	1359
Chapter 128.	Estimation of Soil Erosion Using Modified Universal Soil Loss Equation (Musle) in A GIS Environment Chandramohan T., M. K. Jose, Purandara B. K.	1367
Chapter 129.	A Study of Effect of Sand Mining on Riverine Environment Mathew K. Jose, Shantanu K.Y., B. Venkatesh	1378
Chapter 130.	An integrated Approach for Arecanut Crop Health Monitoring <i>Bhojaraja B. E., Amba Shetty, Nagaraj M. K.</i>	1387
Chapter 131.	Environmental Impact Assessment for Improving Soil Health and Crop Productivity of Tea Plantation in North Eastern India Nanda Kumar Singh, Haorongbam Jayashree Rout, Laxmi Narayan Sethi	1397
Chapter 132.	Development of an Indigenous Effluent Treatment System for Chemical Processing of Textiles in Cottage Sector <i>Prabir Kumar Choudhuri</i>	1408

Chapter - 23

Assessment of Groundwater Level In Southwest Punjab, India

Gopal Krishan¹, M. S. Rao², A. K. Lohani³, C. P. Kumar⁴, K. S. Takshi⁵, N. K. Tuli⁶, R. S. Loyal⁷, G. S. Gill⁸

 ^{1, 2, 3, 4}National Institute of Hydrology, Roorkee 247667, Uttarakhand, India
 ⁵ Irrigation and Power Research Institute, Amritsar, Punjab, India
 ^{6, 7, 8}Department of Geology, PanjabUniversity, Chandigarh, India

Abstract : The current evaluation and analysis of groundwater level monitoring has been carried out in 6 observation wells in 6 blocks namely Bhatinda, Maur, Nathana, Phul, Sangat and Talwandi of Bhatinda district in southwest Punjab. Across these blocks, detailed water level data sets has been generated sequentially on monthly basis over the last 8 years between January 2006 to December 2013 for assessing the patterns of groundwater level trends.

The observed datasets point towards the declining and fluctuating groundwater levels in the Bhatinda district. Analysis of water table depth has shown that the groundwater depth shows variation from 7.63 to 10.58 m (bgl) in Bhatinda, 10.95 to 12.09 m (bgl) in Maur, 11.83 to 16.51 m (bgl) in Nathana, 11.71 to 18.64 m (bgl) in Phul, 6.77 to 7.86 m (bgl) in Sangat and 7.20 to 8.32 m (bgl) in Talwandi. Graphical statistics interpret a steep increase in water level depth of 6.92 m as observed in Phul block, followed by 4.69 m in Nathana and the least increase in water level depth was observed in Sangat block. Existence of fresh water zones upto deeper levels, as have been established in the current work in the Phul and Nathana blocks, reflect on the declining water table levels and the consequential difficulty of its extraction.

Keywords: groundwater, fluctuation, trend, Bhatinda, Southwest Punjab

1. INTRODUCTION

The ever-increasing demands of agriculture, industry and domestic sectors have put a severe pressure on the available resources and have adversely impacted in the form of long-term decline of groundwater levels (Rodell *et al.* 2009). The intense agricultural and industrial activities in the semi-arid southwestern part of Punjab state has resulted in numerous changes in cropping pattern. Hence, the consequential steep increase in demand for irrigation water has arisen, with immense stress on the quality of groundwater as well. Rising of water table, high salinity and water-logging are visible effects, reflected in geological and sedimentological conditions in the hydrological basin (Vashisht, 2008). Combined together, in Punjab, Haryana, Delhi and Rajasthan, falling in arid-semiarid region with around 50cm of annual rainfall, groundwater is being depleted at a rate of 4.0 (Huffman et al., 2007; Rodell *et al.* 2009). The latter information is based on the satellite data,

related to Grace satellite programme (The Gravity Recovery and Climate Experiment) instituted by NASA. Different trends in water table decline from Central Punjab have been suggested by Vashisht (2008) upto more than 10m in a year. Further, Punjab has highest average stage of groundwater development of 98% and is overexploited (Jha and Sinha, 2009).

The Punjab plains in the past 3-4 decades witnessed a boom in groundwater use and numerous important works exist on the problem of depleting water quality and fall in water tables (Dhawan 1995; Sondhi *et al.* 2001; Ambast *et al.* 2006; Krishan *et al.* 2013a, b; Krishan *et al.* 2014a, b, c; Sharma *et al.*, 2014). Many districts of Punjab show 100% or even greater levels of exploitation and the same is exhibited by a secular decline in pre-monsoon water tables except for extremely wet years. Irrigation has been a major cause for high water level depletion (Rodell *et al.* 2009).

To assess the groundwater level fluctuations and trend monitoring has been carried out in 6 observation wells in 6 blocks namely Bhatinda, Maur, Nathana, Phul, Sangat and Talwandi of Bhatinda district in southwest Punjab. Across these blocks, detailed water level data sets has been generated sequentially on monthly basis over the last 8 years between January 2006 to December 2013 for assessing the patterns of groundwater level trends.

1.1 Study area

The study is carried out mainly in the Bhatinda district of Punjab. The district covers an area of 3369 sq. km and comprises of 7 blocks (Bhatinda, Nathana, Rampura, Phool, Talwandisabo, Sangat, Maur). The study area is situated between 29°33' and 30°36' North latitude and 74°38' and 75°46' East longitudes in the southern part of Punjab (Fig. 1). It is nearest to the Thar Desert of Rajasthan and far away from the major rivers that run through the state. The monsoon is scanty and meager. The average rainfall is 410 mm. The district is situated within the Satluj-Ganga plain.

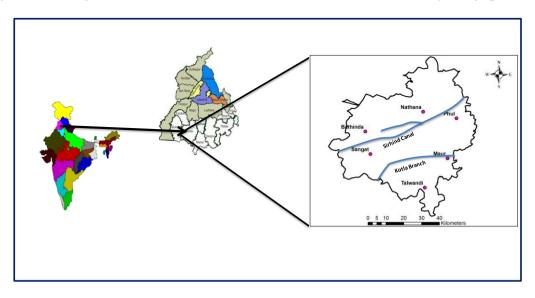


Figure 1. Study area.

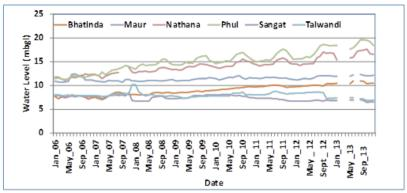
2. MATERIAL AND METHODS

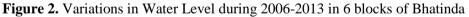
The monthly water level data at a depth of ~60 m aquifer was measured from 6 blocks namely Bhatinda, Maur, Nathana, Phul, Sangat and Talwandi of Bhatinda district in southwest Punjab. Across these blocks, detailed water level data sets has been generated sequentially on monthly basis over the last 8 years between January 2006 to December 2013 for assessing the patterns of groundwater level trends. The data processing was done to remove the erroneous data before statistical analysis. The erroneous values were rectified. The box plot method is used to statistically analyze the data. The box part of a box and whisker plot represents the central 50% of the data or the Inter-quartile Range (IQR). The lower edge of the box plot is the first quartile or 25th percentile.

3. RESULTS AND ANALYSIS

As evident from the figures 2 and 3 that the water table depth shows variation from 7.63 to 10.58 m (bgl) in Bhatinda, 10.95 to 12.09 m (bgl) in Maur, 11.83 to 16.51 m (bgl) in Nathana, 11.71 to 18.64 m (bgl) in Phul, 6.77 to 7.86 m (bgl) in Sangat and 7.20 to 8.32 m (bgl) in Talwandi. Graphical statistics interpret a steep increase in water level depth of 6.92 m as observed in Phul block, followed by 4.69 m in Nathana and the least increase in water level depth was observed in Sangat block. Existence of fresh water zones upto deeper levels, as have been established in the current work in the Phul and Nathana blocks, reflect on the declining water table levels and the consequential difficulty of its extraction.

It was observed from figure 3a that the groundwater level depth was maximum in the month of March in Bhatinda, Maur, Sangat and Nathana blocks and minimum in the month of August in these blocks. It was due to the extraction of groundwater is more in these blocks during the period February-March. It has been found that 78% of the total rainfall occur in the monsoon period (June to September) and during this period the water level depth is also found to decrease in Sangat, Maur, Talwandi and Bhatinda blocks, while the water level is found to increase in Nathana block during September to December and no effect of rain is observed in Phul block.





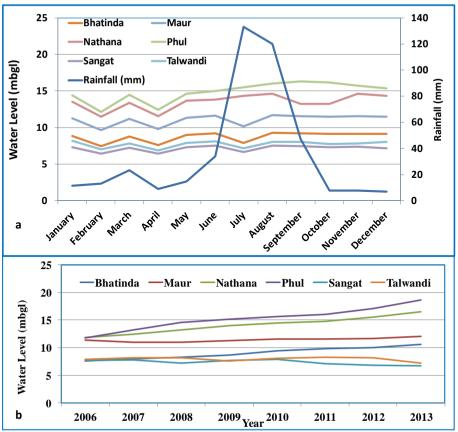


Figure 3. Monthly (a) & Yearly (b) variations in Water Level (2006-2013) in 6 blocks of Bhatinda

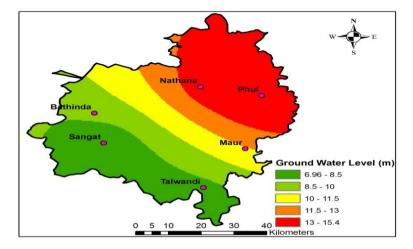
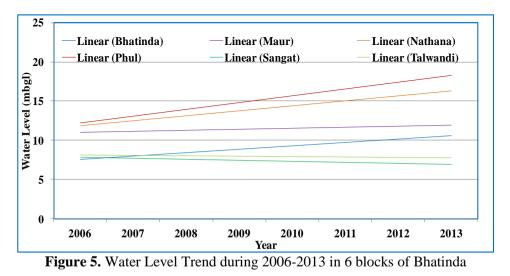
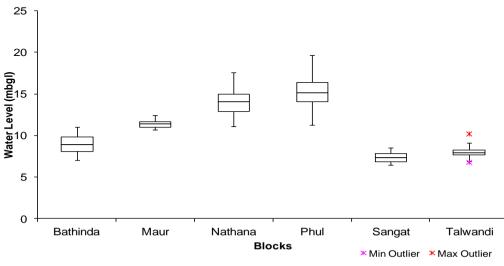


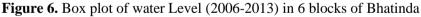
Figure 4. Spatial variations in Water Level (2006-2013) in 6 blocks of Bhatinda

The spatial variation plot shows (figure 4) that the water level is shallow in western parts comprising of Talwandi, Sangat and Bhatinda blocks, where the water level depth is found in the range of 6.96 to 10 mbgl. Intermediate range of 10-11.5 mbgl is found in middle of the district comprising of Maur block. The deep groundwater area is the eastern part of the district comprising of the Nathana and Phul blocks where the water level depth is observed in the range of 11.5 - 15.4 mbgl. This variation is found due to the difference in gradient from east to west.

The water level trend (fig. 5) shows continuous decline in the water table in the order as: Phul>Nathana>Maur>Bhatinda>Talwandi>Sangat







Labels	Bathinda	Maur	Nathana	Phul	Sangat	Talwandi
Min	7.03	10.70	11.10	11.30	6.43	6.80
Q1	8.11	11.04	12.89	14.07	6.88	7.71
Median	8.91	11.40	14.06	15.14	7.36	7.90
Q3	9.85	11.71	15.03	16.43	7.84	8.27
Max	10.98	12.45	17.60	19.62	8.50	10.22
IQR	1.74	0.67	2.14	2.36	0.97	0.56
Upper						
Outliers	0.00	0.00	0.00	0.00	0.00	2.00
Lower						
Outliers	0.00	0.00	0.00	0.00	0.00	2.00

Table 1. B	Box plot	statistics	in 6	blocks	of Bhatinda
------------	----------	------------	------	--------	-------------

As evident from the table 1 and figure 6 that distribution of the data is almost symmetrical. The maximum inter quartile (2.36) is observed in Phul block and the least (0.56) is found in Talwandi block. There are 2 outliers each in upper and lower are found in Talwandi block.

4. CONCLUSIONS

Graphical statistics interpret a steep increase in water level depth of 6.92 m as observed in Phul block, followed by 4.69 m in Nathana and the least increase in water level depth was observed in Sangat block. Existence of fresh water zones upto deeper levels, as have been established in the current work in the Phul and Nathana blocks, reflect on the declining water table levels.

Further, the declining water level trends need to be checked through groundwater recharge and groundwater conservation measures at an early stage. An alarming situation in the near future would seriously damage the agricultural production, which would underpin the regional economy and planning strategies.

5. ACKNOWLEDGEMENT

Authors thank Director, National Institute of Hydrology for all his support and encouragement for this study. Dr. Gopal Krishan thanks BGS-DFID for providing the funds and special thanks to Prof. Alan MacDonald and Dr. Helen Bonsor from British Geological Survey for all the encouragement.

REFERENCES

Ambast SK., Tyagi NK, Raul SK (2006). Management of declining groundwater in the Trans Indo-Gangetic Plain (India): Some options. Agricultural Water Management, 82 (3): 279-296.

Dhawan BD (1995). Groundwater depletion, land degradation and irrigated agriculture in India. New Delhi: Commonwealth Publishers.

Huffman GJ, Bolvin DT, Nelkin EJ, Wolff DB (2007). The TRMM Multisatellite Precipitation Analysis (TMPA) quasi global, multiyear, combined sensor precipitation estimates at fine scales. Hydrometeorology, 8, 38-55.

Jha, BM Sinha S.K. (2009). Towards better management of groundwater resources in India. http://www.cgwb.gov.in/documents/papers/incidpapers/Paper%201-B.M.Jha.pdf

Krishan Gopal, Lapworth DJ, Rao MS, Kumar CP, Smilovic M, Semwal P (2014a). Natural (Baseline) Groundwater Quality in the Bist-Doab Catchment, Punjab, India: A Pilot Study Comparing Shallow and Deep Aquifers. Int. J. Earth Sc. Engg. 7: 16--26

Krishan Gopal, Lohani AK., Rao MS Kumar CP (2014b). Prioritization of groundwater monitoring sites using cross-correlation analysis. NDC-WWC Journal. 3 (1): 28-31.

Krishan Gopal, Rao MS, Purushotaman, P., Yawat, Y.S, Kumar CP, Gupta, S, Bhatia, A.K., Marwah, S. Kaushik, Y.K., Angurala, M.P. and Singh, G.P. (2014c). Groundwater Resources in Bist-Doab region, Punjab, India-An overview. NDC-WWC Journal. (in press)

Sharma Manishi, Rao MS, Rathore DS, Krishan Gopal (2014). An integrated approach to augment the depleting ground water resource in bist- doab, region of Punjab, India. Int. J. Earth Sc. Engg. 7: 27--38

Krishan Gopal, Lohani AK, Rao MS, Kumar CP, Semwal P (2013a). Optimization of groundwater monitoring network in Bist-Doab, Punjab. In: International Conference "India Water Week 2013-Efficient Water Management: Challenges and Opportunities" (IWW-2013)", pp. 274

Krishan Gopal, Rao MS, Kumar CP, Semwal P. (2013b). Identifying Salinization using Isotopes and Ionchemistry in Semi-Arid Region of Punjab, India. J. Geol. Geosci. 2:4, http://dx.doi.org/10.4172/jgg.1000129

Rodell M., Velicogna I, Famiglietti, J.S. (2009) Satellite-based estimates of groundwater depletion in India. Nature, 460, 999-1003

Sondhi SK, Kaushal MP, ,Aggrawal R (2001). Management of GroundwaterResources in Punjab. In ICAR-IWMI Groundwater Policy Initiative-2001.

Vashisht, A.K. (2008). Status of water resources in Punjab and its management strategies. J. Ind. Water. Res. 28, 1-8.